Expert Group Meeting on secure land tenure: 'new legal frameworks and tools'

November 10-12 2004, UN Gigiri in Nairobi, Kenya

# Upgrading and Land Titling in Informal Settlements

#### **Manica City**

#### MANICA PROVINCE, CENTRAL REGION - MOZAMBIQUE

#### the great importance of the PSM true color quickbird satellite image as a cartographic document

Carlos T. G. Trindade

for the paper please ask ctgtrindade@yahoo.com

# intervention area

Ø Josina Machel neighbourhood, Manica City.

#### support

- **Ø** German Co-operation for Development (GTZ)
- Ø Municipality of Rome (Italian Cooperation)

#### technical assistance

Ø Faculty of Architecture and Physical Planning Eduardo Mondlane University (Maputo)



main objectives of this *participatory planning* experience

Ø <u>confirmation</u> of land tenure rights to the inhabitants of informal settlements.

Ø regulate the land use and provide basic infrastructures.

#### a background to this settlements

also known as spontaneous, unauthorized, slums, illegal settlements, etc.

- **q** almost 80% of urban inhabitants of Mozambique are living in the informal settlements of towns and cities.
- **q** individual residences with raw brick or cement block walls and thatch or zinc roofs.





#### the main problems

- Ø there is always <u>lack of basic urban facilities</u> such as roads, drainage or piped water.
- Ø the erosion: example of the consequence of <u>uncontrolled</u> <u>urbanization</u> that pose a threat to the existence of inhabitants due to the serious damages caused to the environment.





## specific objectives

- Ø to issue any legal title of <u>effective land tenure</u> to inhabitants in order to give them great encourage improving their own dwellings.
- Ø assure, case by case, the <u>minimum access requirement</u>, by constructing either pedestrian ways or compacted soil roads, essential for vehicular traffic in case of emergency and to facilitate the future construction of other basic infrastructures.

the urban planning, in case of informal settlements, does not involve big development projects, but to improve living conditions in these settlements with minimum interventions. (Tribillon, 1993).

# Because of the <u>doubts</u> the Municipality could have about the rights of land use in those settlements, the Faculty of Architecture and Physical Planning

of the Eduardo Mondlane University

was invited to elaborate a juridical report about the land

question in those settlements

#### **General Principles**

In Mozambique the <u>land is a property of the Government</u> and it can not be sold or, in any other way, acquired by the user, mortgaged or used as lien (Art: 3), but:

- **q** the <u>Right of Land Use</u> and Exploitation "Direito de Uso e Aproveitamento" (DUAT) can be <u>transmitted by inheritance</u> (N° 1, Art: 16);
- **q** the titular of DUAT <u>can transmit the *infrastructures*, *constructions* <u>and benefits</u>, through public deed preceded by a Governmental Authorization. (N° 2, Art: 16);</u>
- **q** In the case of urban buildings, with *the <u>transmission of the building</u>*, <u>is also transmitted the DUAT</u> (N° 4, Art: 16);

one of the main DUAT acquisition ways

Ø Occupation by national single people who, with <u>good</u> <u>faith</u>, be using the land for <u>at least ten years</u> (line b, Art: 12);

The Request authorization process

Ø first phase - where is emitted a <u>provisory authorization</u> "autorização provisória" with a <u>maximum duration</u> of five years for national people and two years for foreign people (N° 1 and 2, Art: 25);

**Ø** second phase - comprises a <u>definite authorization</u> and the <u>emission of</u> <u>the title</u> (Art: 26);

The competence of the Municipality of Manica and the application of the Land Law Regulation "Regulamento da Lei de Terras" (Decree 66/98 of 08/12/98)

according this regulation:

Ø when necessary or requested, the areas that are comprised with the right of land use and exploitation <u>acquired by good faith occupation</u> <u>can be identified and registered</u> in the National Land Cadastre "Cadastro Nacional de Terras" (N°3, Art: 10); it is understood that this process has to be conducted through the Municipality Cadastre Service;

The competence of the Municipality of Manica and the application of the Land Law Regulation "Regulamento da Lei de Terras" (Decree 66/98 of 08/12/98)

according this regulation:

Ø The *demarcation*, is a part process to the right <u>acquired by good</u> <u>faith</u>, where after being emitted the <u>provisory authorization</u> the Cadastre Services will notify the solicitant the necessity to make the <u>demarcation</u> (N° 1 and 2, Art: 34, having also reference of Art: 30.)

The competence of the Municipality of Manica and the application of the Land Law Regulation "Regulamento da Lei de Terras" (Decree 66/98 of 08/12/98)

## in this ambit:

- Ø the inhabitants have the conditions predisposed: customary practices, occupation by good faith for at least ten years, provisory authorization with no immediate necessity of demarcation;
- Ø there are minimum conditions for the attribution of DUAT, that would start since the emission of the *provisory authorization*, that in reality, it would be a form of *confirmation* "comprovação" (Article 15);
- Ø the residents have the <u>right of land use independently</u> of the type of authorization or recognition made by the Government.

#### another discussed hypothesis (main objectives)

- Ø The possibility to <u>begin a dialogue</u> between the Municipality and the residents <u>recognizing it's existence</u>, giving enough time to reflect on the most adequate form of titling;
- Ø communicate each of the occupiers through a letter, as the objective to value and confirm the survey and registration made, with data about: the name of the occupier, lot number, total surface, number of buildings, type of the construction material used for each building and also a note of prohibition referring to eventual new constructions, changes and/or enlargement, with no previous solicitation.

#### another discussed hypothesis (main advantages)

- Ø The beginning of a dialogue between the Municipality and the residents, <u>recognizing that they exist;</u>
- Ø The <u>implicit recognition of the occupation</u>, obliging the Municipality to feel the necessity finding the solutions to the problem;
- Ø To <u>give enough time</u> to choose among the different possible <u>alternatives for the titling</u>.

#### what kind of documents before emission of the title

Manica CONSELEO MUNICIPAL DA CIDADE DE MANICA (24.A. REGISTO DE DERITTO DE LIO E APER Mannel Unis ACULANCIA MUNICO - JOSTANA MACHEL INVESTIGATION ACTORS - BANA de hebridede 2.3 A NON TENNINGROUTH NOREGITY 1 & MARIODERINS DECK THERE MADE AN Labordede THERE'S JF7 L3 A OBSTRAMBORN TERMINALY 14 A LENRINGROBING DESIGN TALLBOOM A04.00178 interaction with ARTELANDER PIDENTEM ADDIVISION **DITKO** 4 GOUPAGAN BATA DO REGENTE anna construget residenced con con de 50 maters quadrater a con antre com cono de tractor quadrator Tecn parço nm 32 18 18 DEBOCK TEPOCH GROUP + REPAIR 1994 124.A **INCOME** Go Marners neuronanna <u>1. e Spekas Interseta pel en sela vi en 7. A cardinant</u> tanta ded e sue a termenta de llane a tanta administra em cingen de anne. La dance de la contenta de llane da tanta de la contenta de la contena de la contenta de ute nechose we sugare association

Nacala (north of Mozambique) occupation license given in the ambit of the block mapping and legalization of occupations in semiurbanized zones parceled between 1975/85.

CADASTRO EM ZONAS SEMI-URBANIZADAS EM NACALA	<image/>
---	----------


## existent imagery

initially

ü <u>aerial photograph</u> (1985)

subsequently

ü satellite Image
QuickBird Sub-meter
0.6m PSM true color
(March, 2003)




## first mapping

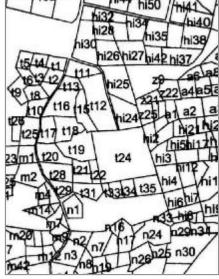
- Ø a brief low-cost survey of the area carried out by the local technicians <u>using an aerial photograph dated 1985</u> where the situation was evaluated, identified the priority actions and prepared an initial register of land tenure;
- Ø in this quick survey data of <u>about 800 lots</u> were collected;
- Ø the survey had the participation of 15 local volunteers.

#### first mapping results

Ø rustic mapping of plots (real estates limits);

- Ø data processing results in GIS (geographic information system);
- Ø compiling of data collected during the fieldwork, for each plot.





CODIGO	RESIDENTE_	PROPRIETAR	PROPRIETAR
a1	Tomé Xavier	Dono	Dono
a10	Laurinda	Dono	Dono
a2	Z Vinhica	Dono	Dono
f7	António Bechane	Dono	Dono
f7	Armando Manejo	Dono	Dono
f8	Ernesto Chiganda	Dono	Dono
f9	Jaime Jafar	Dono	Dono
g1	Alexandre Chabulo	Dono	Dono
g2	Direcçao Distrital da a	Dono	Dono
g3	Direcçao Distrital da a	Dono	Dono
g4	Direcçao Distrital da a	Ausente	Nao dono
ĥ1	Anda	Anda	Nao dono
h2	Benjamim Njani	Banco BIM	Nao dono
h3	Piscina	Piscina	Nao dono
h4	Sem residente	Banco Austral	Nao dono
h49	Cecilia Maria	Domingos	Nao dono
h5	Chindequere	Chindequere	Nao dono
h50	Luis	Plas	Nao dono
h51	Paula moises	Paula	Nao dono
h6	Geologia e minas	Dono	Dono
h7	Mário de Deus	Dono	Dono
h8	David Elias Mati	Dono	Dono
hi1	Manjate	Sher	Dono
hi10	Noe Bingamo	Dono	Dono

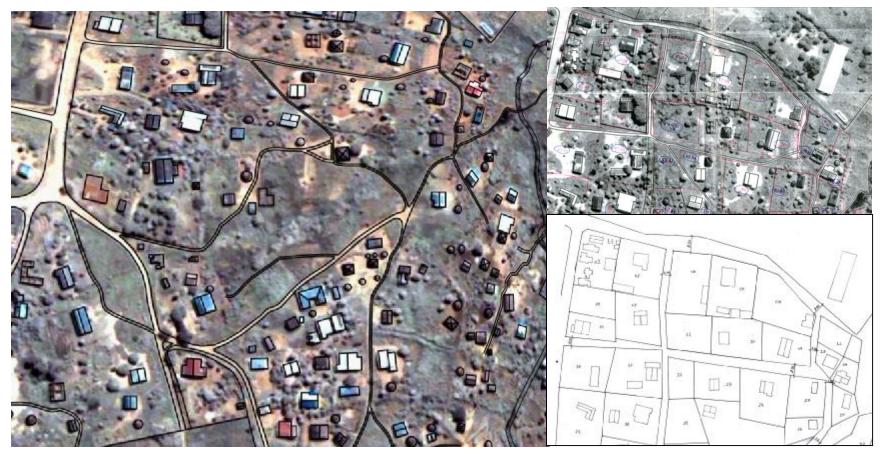
## data Updating with Satellite Image

- This image enabled us in a <u>very short time and at limited costs</u>, to get a credible cartographic base in order to prepare a simplified register of informal occupation.
- The image has been used without any geometric correction that would enable us to compare and correct the "<u>rustic mapping</u>" based on 1985 aerial photograph;
- Initially, the image was treated using basic software, such as **PhotoShop**, and later it was inserted in the software **AutodeskMAP**, with the purpose of producing an <u>approximate cartographic restitution</u>;
- The result was printed as a <u>map</u>, used to identify the priority actions and, when enlarged in adequate size (for example: <u>1:500</u>), <u>used for fieldwork</u>.

## the results using the Satellite Image

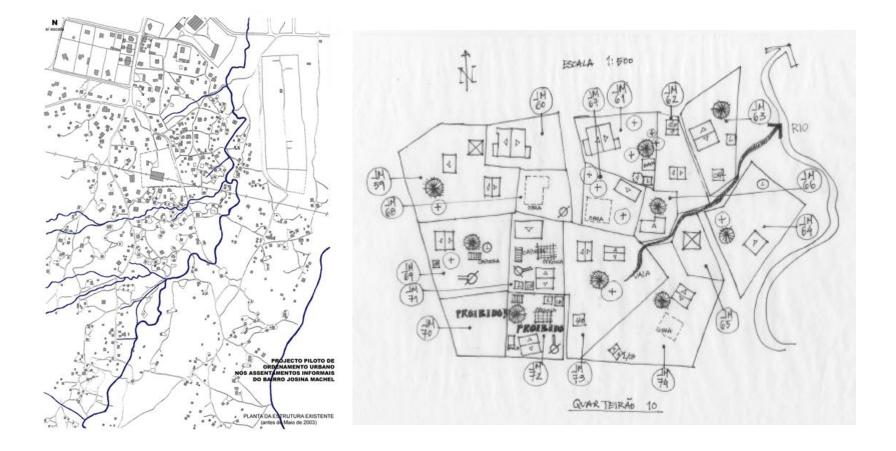
#### approximate restitution and delimitation of lots

(supported by the field work)



#### the results using the Satellite Image

the survey of existent constructions, mapping the blocks, adjusting the lots wherever it is necessary and improving the public streets.



# the participation of the local community

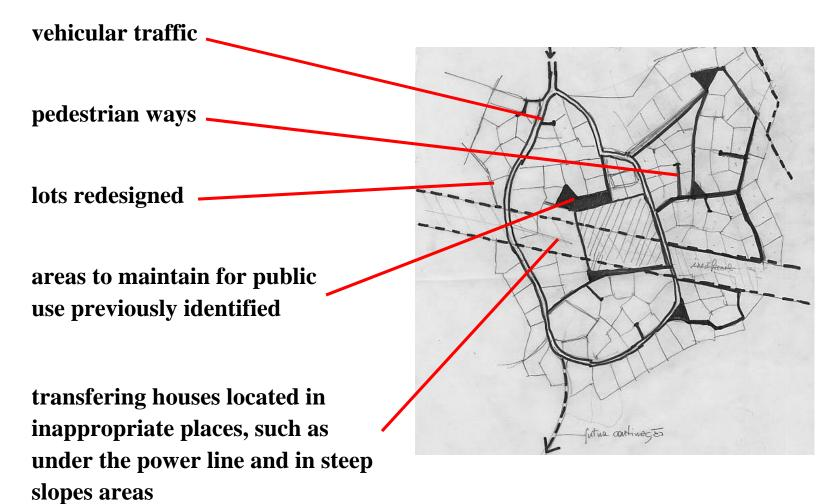








#### the possible urban design (obtained results)



## conclusions

Ø the intervention would play the role of a <u>pilot project;</u>

Ø the project would be <u>easily replicated</u> under the situations of many other Mozambican cities and towns, because it is <u>manageable at the</u> <u>local level</u>, and it has lower costs, if compared with those usually planned in analogous projects;

Ø if this planning exercise achieves at all its expected results the experience can be considered as an methodology for managing urban growth and transformation processes that <u>will link the plan to its</u> <u>implementation</u>.

that's why...


we are proposing to extend the methodology,

where is included also the use of satellite imagery


## that can be ordered now orthorectified (ikonos and quickbird)

and stereopairs for photogrametry scope (ikonos)


#### city of Tete, center of Mozambique (UN-HABITAT *"cities alliance"*) using IKONOS 2003 PSM true color 1,0m resolution



city of Chókwè, south of Mozambique (UN-HABITAT "cities alliance") using high resolution 2000 Ortophotos



city of Catandica, center of Mozambique German Co-operation for Development (GTZ) using QuickBird Sub-meter 2004 PSM true color 0.6m resolution



# Kanimambo

Obrigado

Thank you