Annual Meeting 2006 and Symposium FIG Commision 7 – Bled, Slovenia 12. – 16. May 2006





Economic association of geodetic service providers of SLOVENIA Central section of land surveyors at the Chamber of Engineers of SLOVENIA

INTRODUCTION

We are here to present two organisations that connect geodesists from all Slovenia:

- Economic association of geodetic service providers (unions geodetic companies)
- Central section of land surveyors at the Chamber of Engineers of Slovenia (unions responsible land surveyors)





INTRODUCTION

Main working fields of geodetic companies in Slovenia:

FIG 2006

• GIS

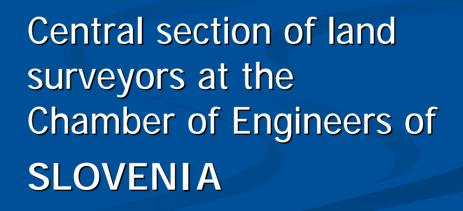
- Geodesy
- Real estates
- Environment







Economic association of geodetic service providers of SLOVENIA



MATIČNA SEKCIJA

TOV

EODE

G

GENERAL INFORMATION ABOUT CLUSTERS

• Cluster is represented by group of geographically close located enterprises and organizations linked on the basis of joint characteristics and complementarities

• Cluster is a partnership between enterprises, research and financial institutions in which the joint developmental cluster unit is institution for integration

• Project character of clusters and mostly new approach for competitiveness expansion also represent their characteristic



MEMBERS

- 16 bigger geodetic enterprises
- 66 smaller geodetic enterprises
- Over 600 employees

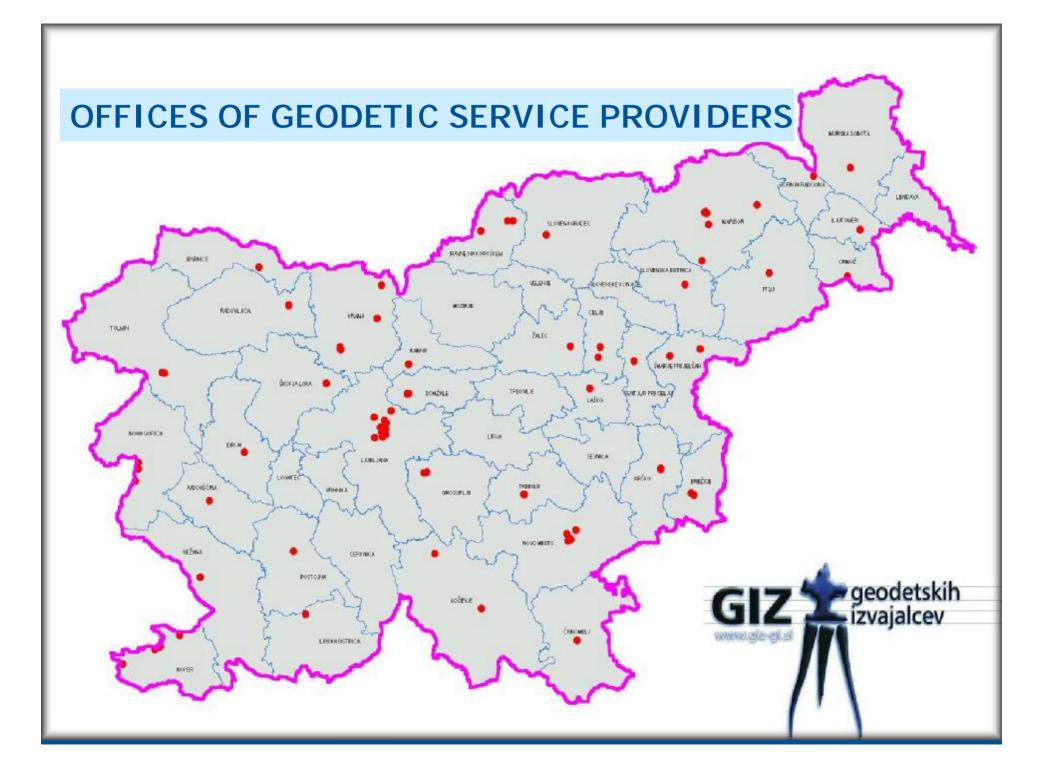
Total members	Ltd.	Self- dependent entrepreneur	Joint-stock company	Unlimited liability company	Institut + Faculty
82	59	12	8	1	1 + 1



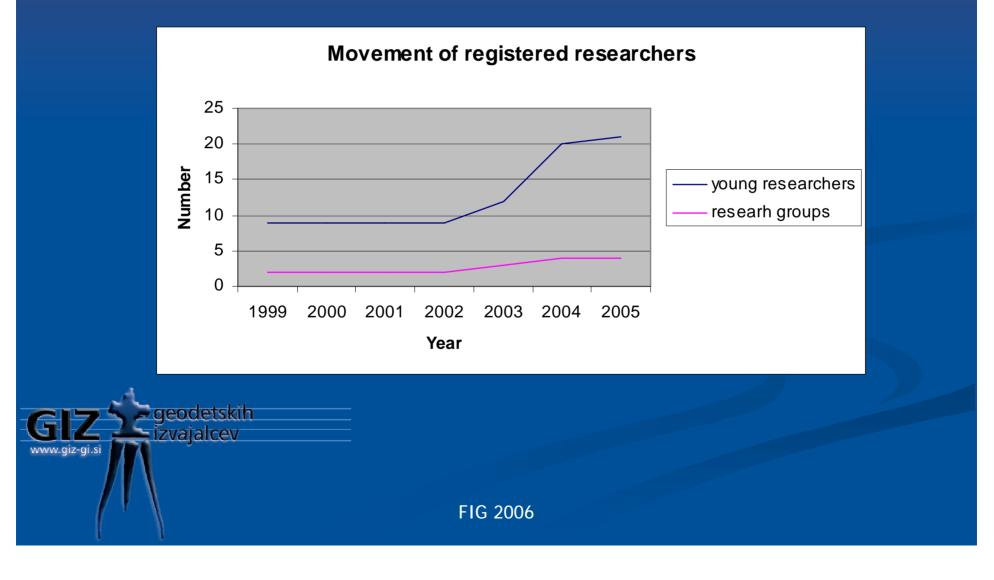
EDUCATION STRUCTURE OF BIGGER COMPANIES

	Geodesy	Other fields
Doctor	3	-
Master degree	10	9
Bachelor degree (4 years)	94	78
Bachelor degree (3 years)	51	8
Bachelor degree (2 years)	63	17
High school	151	121
TOTAL NUMBER	372	245





ENLARGEMENT OF DEVELOPMENTAL CAPACITIES



STRATEGIC DEVELOPMENT ORIENTATION

Incorporation into technology platforms:

- European construction technology platform (ECTP),
- ERTRAC (European Road Transport Research Advisory Council),
- eMobility (The Mobile and Wireless Communications Technology Platform),
- platform EKOPLAT.







Economic association of geodetic service providers of SLOVENIA Central section of land surveyors at the Chamber of Engineers of SLOVENIA

CENTRAL SECTION OF LAND SURVEYORS

Land Survey Service Act and Real estate, national border and spatial units act

- confirmation of expert ´s detailed report responsible geodesist
- register of geodesic engineers 178 members
- register of geodetic companies 150 companies
- leadership: chairman and managing committee
- minimal tariff conditions for geodetic services

BODIES

MATIČNA SEKCIJA G E O D E T O V

📚 Council

- is a body of Central Section of Land Surveyors at The Chamber of Engineers of Slovenia
- numbering 5 members
- it published treated matters together with decisions and so it is causing a certain geodetic practice

Management board

Assembly of section

VISION

MATIČNA SEKCIJA G E O D E T O V

- representing interests of members
- professional development of geodesy
- professional improving and education
- standardization

proposal of changes of existent acts and initiatives for new legal definitions of areas, that in our opinion aren´t defined well enough

international connection