

COUNTRY REPORT

MALAYSIA





Malaysia



Malaysia Convention and Exhibition Bureau

Land Surveyors Board Malaysia

Mapping Malaysia



LAND ADMINISTRATION & CADASTRAL

SURVEY

d are state matters

Alienation
Begistration of titles
Acquiring of land
Issuance mining pernotes
Gazette of reservation
Land Transfer

Registration

ds and Torrens System acca & Penang Helping hand for the Orang Asl



Primary Statutes;

RECONTER OF NATIVE TITLE

91,1,01

National Land Code (NLC) 1965 established uniform land administration system

Sabah Land Ordinance (State of Sabah) Sarawak Land Ordinance (State of Sarawak)



sular Malaysia;

dministered State Land

Coordinated by the artment of Land &



ffices





PELAN LANTA DI LUAR BANGUNAN M PETAK AKSESORIA HINGGA A15 BKALA 1 : 200

Mt

Qualified Titles

market

Distant.

Serguren N

Tok Semeniana Pilitian P2 I I PA(\$)10000

......

ntroduced in 1965 ssuance of title in advance of final survey Supports vibrant land

> ACCESS NOTICE Eargunan M1 : FA(2) 102005-01 hingga 102005-06

hingge 102006-

PELAN LANTA BANGUNAN MI TINOKAT B3 BKALA 1 : 500

23/21

eareneze

Pelak Akaeson PA(2)

102008-02 102008-02 102008-02 102008-02 102008-02 102008-02 102008-02 102008-02 102008-02 102008-02 102008-02 102008-02 102008-02 102008-02 102008-02

14/4-5-5

UR Sym

ANDAR KUALA LUMPUR SEKSYEN 47 OT 644 (PA 100408) NOMBOR HAKMILIK G73 LUAS LOT 644 = 9482m* SKALA 1 : 2000



some gjurujkur Beresen di bereih Arts ukur Teneh Beresen 1955 (Atta 458), menopraku behave pengukuran mera pesarih terio disadakan, terio dipaknet an ditance di dita unan saya sayu di beren antan dan penyakan saya sendi secara tengung di berkihar sendahartah an penyakan saya sendi secara tengung di berkihar sendahartah an penyakan saya sendi secara tengung di berkihar sendahartah an penyakan saya sendi secara tengung di berkihar sendahartah an penyakan tengung di berkihar senara tengung di berkihar senarakan senarakan berkihar senarakan rjäluar semeta-mata mengikut Reraturan-peraturan Juruukur Tandh dan bahawa pelan ini secara tepat mewakil pengukuran yang telah harbulan umaten pada

Jukur Tanah Yang Dilesen di bewah Alda 450

LUKUR PUBLWP 50-04

L PTG PTG WP 6/234504

A KADA STER 85-B-II-3





Federal Lands;

Federal Land Commissioner Act (1957) Department of Director General of Land & Mines Malaysia (JKPTG)



LAWS OF MALAYSIA

REPRINT

Act 349

FEDERAL LANDS COMMISSIONER ACT 1957

Incorporating all amendments up to 1 January 2006





> JKPTG

- Real estate manager for the Federal Government
- Provides expertise and consultation in land administration
- No executive powers on land enforcement







Survey and Mapping is under the jurisdiction Federal Government. Cadastral Surveying -

> Peninsular Malaysia Conducted by Department of Survey & Mapping Malaysia (JUPEM)



Land & Survey Sabah (for Sabah)



and & Survey Sarawak (for Sarawak)







JUPEM; Cadastral Reform

To cope with increasing Qualified Titles. Adopts coordinate based systems Tapping full potential of GNSS Changes to land law and survey regulation





e-Projects

efficient public delivery system

e-Go

Towards digitally connected government by the year 2015.





Existing eProjects

eLand – eCadastre – eLJT – eJKPTG – MyGDI

Objective; Better service and integration in Land & Survey Administration for the 'rakyat' (community)







Eland - Single Point of Contact (SPOC) for all land and landrelated matters transaction

E-Tanah for two more states

Negri and Malacca will adopt it next year

BY MANJIT KAUR maniit@thestar.com.my

NUMBER OF STREET

HE e-Tanah system, now available only in Penang, will be introduced next in Negeri Sembilan and Malacca for customers to complete each transaction in 15 minutes the manual »It will be fully implemented in Penang by November«

ent Minister the elect the state h had been ober 2005. EMBAS

Penang by em next in full impletold newst's heads in

"For quit rent, a total RM282,596,486 was

collected under the system, and from the amount, RM210,804.58 was paid online," he added Douglas also stressed that some quarters in

Penang had mentioned that the ministry was downsizing the project.

"This is not true as we can see that the project will be implemented fully by November," he added:



ong and incomplicit data and y comprision o Tanah ja throe

shaft a belong of a the state and an invited termina de di 1 militari

n quit rent d developand a second second the other states - charten during the A losses in third, Inc. product \$6.7 d pr ion) would has been an and and a the local in the other work. 29 transac-

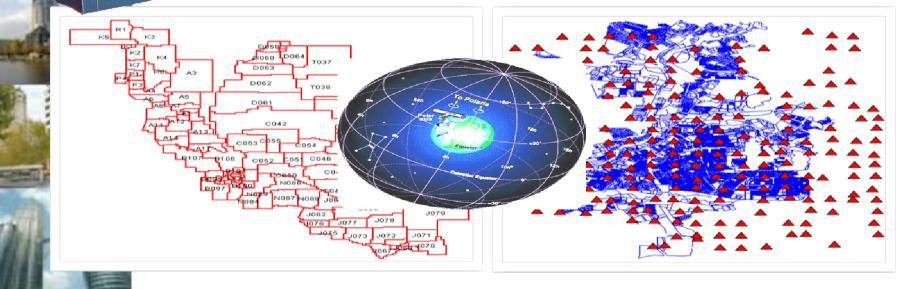
ie e-Tanah e and nonNATURAL RESOURCES AND ENVIRONMENT MINISTER DATUK DOUGLAS UGGAH

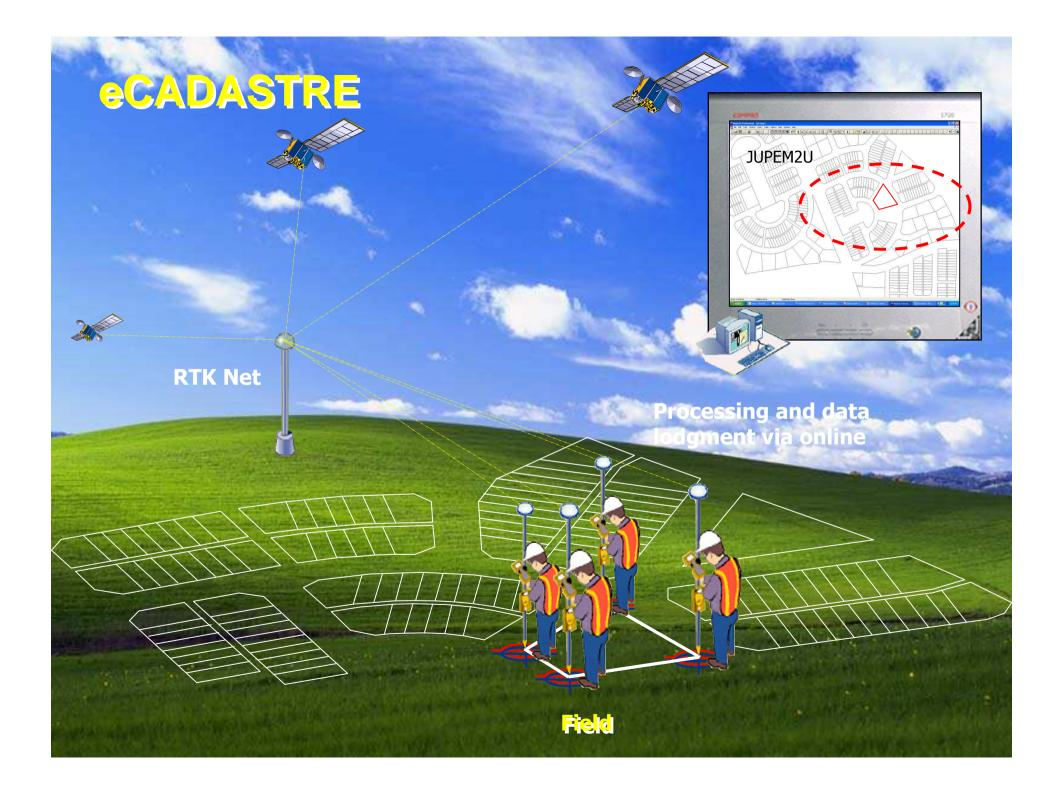


JINTH AYSIA PLAN

eCadastre –

Customised application system modules developed to set up a survey accurate database comprising of all surveyed land parcels







eLJT –

Online system connecting Licensed Land Surveyor and the Land Surveyors Board providing 24 x 7 connectivity and dealings.



eJKPTG – Land Alienation, Land Acquisition, Reservation Of Land for Federal Gorvenment





MyGDI – Malaysia Geospatial Data Infrastructure (MyGDI);

weight a contine access to geospatial
mormation;

ensure the accuracy, ineliness, correctness and consistency of data be used in planning, velopment and management of land sources; and avoid duplication of effort in the collection of data;









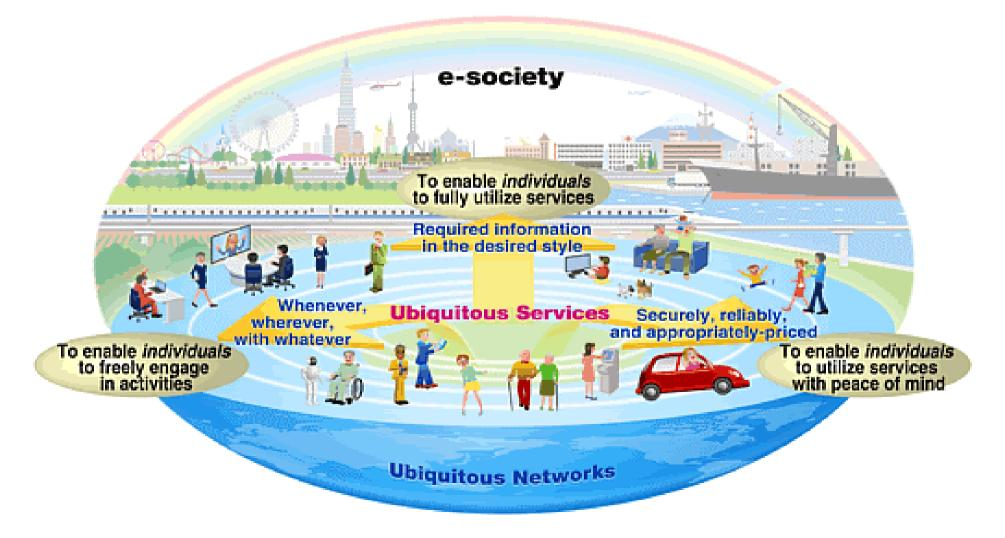
Outcome of Fully Integrated System

- Lessen the need of Qualified Title
- Shorten processing time
- > Ubiquitous environment
- Spatially Enabled Government in Land & Cadastral Administration



e-society, a society full of Ubiquitous Services

- OKI contributes to the realization of Ubiquitous Services -





THANK YOU

