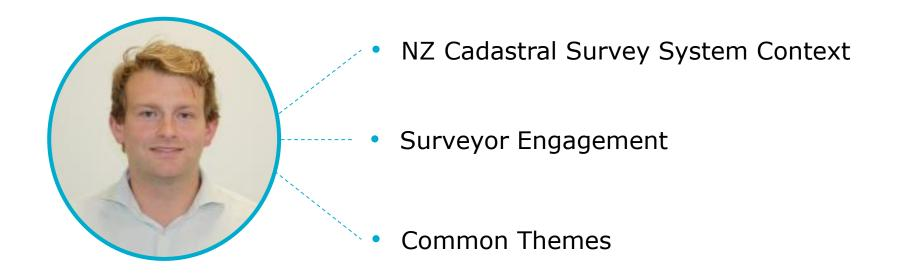
NZ Surveyor Perspectives on opportunities for improvement in the NZ Cadastral Survey System

Nick Stillwell, Lead Consulting Surveyor Survey and Spatial New Zealand



Outline

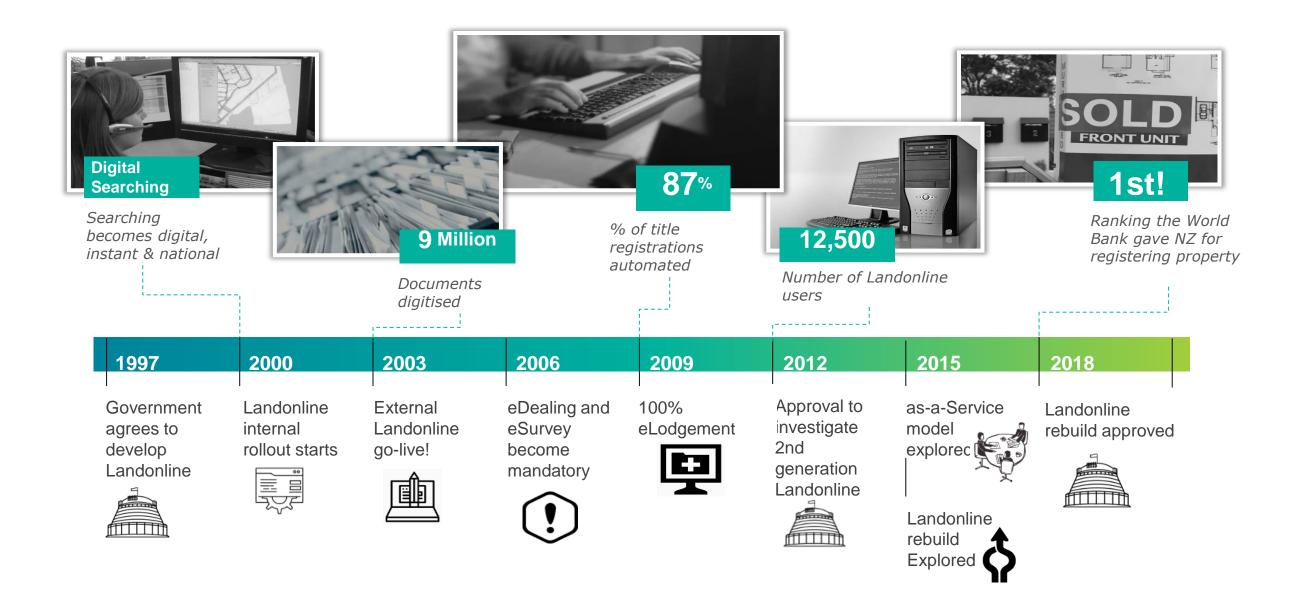




CONTEXT

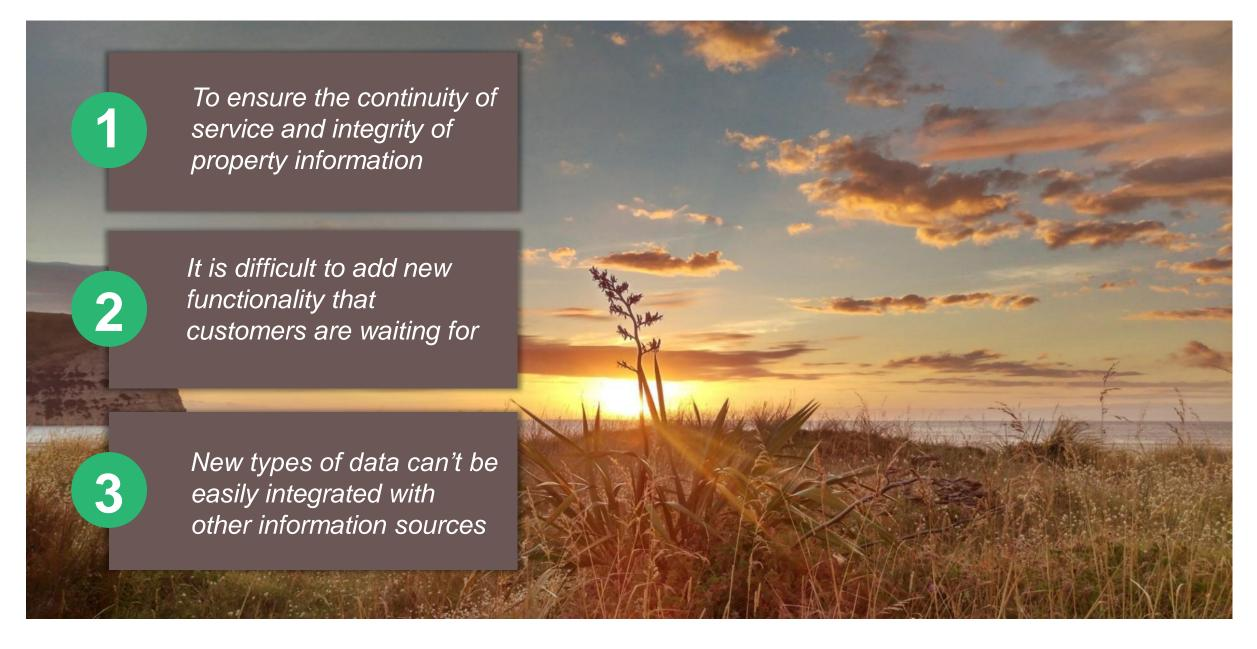


Landonline History



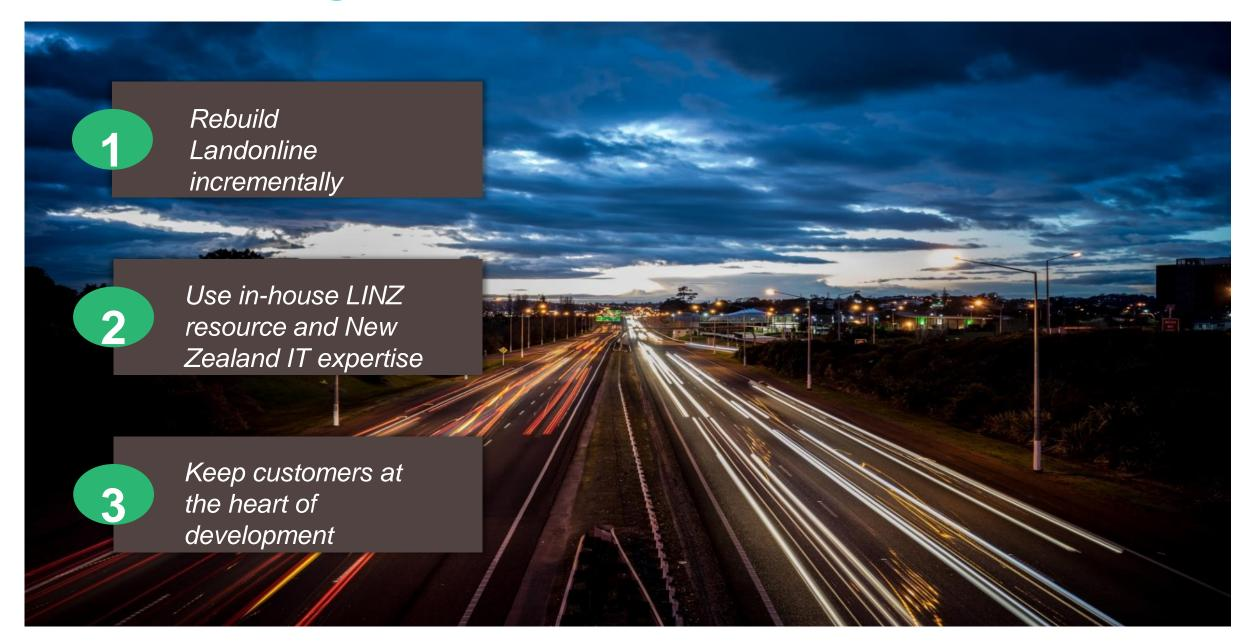


LINZ Drivers for rebuilding Landonline





How will LINZ get there?






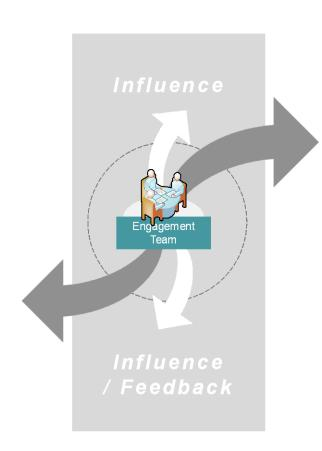
SURVEYOR ENGAGEMENT



Step External Engagement – Governance Level

THE PROGRAMME





EXTERNAL STAKEHOLDERS





Stakeholder and User Communities



Land Titles Committee

Survey Working Group

Other Working Groups as required







Programme Delivery







Consulting Surveyor - Principles







- Lead Consulting Surveyor position established
- Feedback sought on issues from 700 surveyors around New Zealand
- Common themes identified with Survey Working Group
- Feedback provided to LINZ before business case
- Engagement with surveyors as thinking evolves
- Feedback provided to LINZ throughout the programme



FEEDBACK THEMES



Feedback Themes

Issues working between systems must be resolved...

The current CSD plan needs improvement...

Search needs
to be more
intuitive...



We need one good set of validation tools...

