Free Internet Access in Cadastral Data -First Experience in the Czech Republic

Ivan Pesl, Jiri Rydval, Vaclav Slaboch Czech Office for Surveying. Mapping and Cadastre (CUZK)

Contents:

- Introduction
- · Remote access to the Czech Cadastre
- New free access to selected cadastral data
- Outlook for the near future
- Conclusion

FIG WW 2004, Athens, Greece, May 22-27, 2004

1

3

The Czech Cadastre of Real Estates listory Land Cadastre + Land Registry (19th cent. - 1/2 20th cent.) separate technical and legal instruments public access to information . *Real Estate Registry* (1964-1992) preference of registration of usership to ownership technical instrument co-operating with State Notaries access to information restricted to "entitled interest" first steps in automation of updating and providing information The Czech Cadastre of Real Estates (1993-) multipurpose parcel-based land information system unifying technical + legal aspects (title registration) administered by central body of state administration – the Czech Office for Surveying, Mapping and Cadastre in Prague

and Cadastral Offices in regions public access to cadastral information

2

FIG WW 2004, Athens, Greece, May 22-27, 2004

The Course of Digitalization of the Czech Cadastre


- Concept of digitalization of the Cadastre 1993 Technical modernization of Cadastral Offices 1992-1994 • Conversion of descriptive information of the Cadastre including completion of missing data 1994-1998 Start of conversion of cadastral maps 1994 WAN of the Cadastre • 2000
- Implementation of the Information System of the Cadastre 2001 Paid Internet access to cadastral data for external users 2001 Free public Internet access to selected data 2004 Start of digitalization of the collection of deeds 2004

FIG WW 2004, Athens, Greece, May 22-27, 2004

Remote access to the Cadastre On-line Internet access to up-to-date cadastral information from the whole Czech territory: - Descriptive data (detailed information on owners, parcels and interests in land – 100% of the territory) - **<u>Geodetic data</u>** (vector digital cadastral maps – 30% ČR) Conditions: - Registration and contract with the provider (CUZK) - Prohibition of unauthorised data dissemination - Initial payment in advance (paid access) Clients-- free access (since April 2004) – municipalities, regional self-governments paid access – banks, courts, state administration, lawyers, notaries, land surveyors, valuers, real-estate agents FIG WW 2004, Athens, Greece May 22-27, 2004 4

Free Internet access to selected cadastral data Example of information about a building

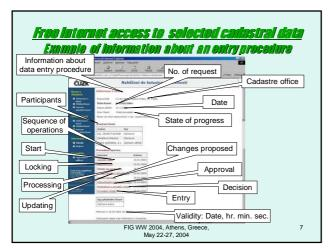
Viewing the Cadastre of Real Estates



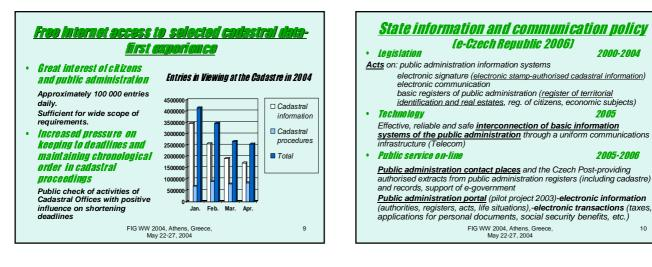
CÚZ) Type of Building Use of building Cadastre unit Land parcel No. List of owners Validity: Date, hr. min. sec. FIG WW 2004, Athens, Greece May 22-27, 2004

Building No.& Cadastre Unit


6







11



Transition to decreased dependancy on the state budget and later cost recovery (general target of the cadastral administration)

deeds

FIG WW 2004, Athens, Greece, May 22-27, 2004

10