IG WORKING WEEK 2017 Helsinki Finland

29 May - 2 June 2017

Presented atth Nav 29 - June 2 **Unmanned aerial vehicles in municipality level 3D** topographic data production in urban areas

> **Olli NEVALAINEN, Tomi ROSNELL, Teemu** HAKALA, Eija HONKAVAARA, Roope NÄSI, Kimmo **NURMINEN**

> > Finnish Geospatial Research Institute (FGI) National Land Survey of Finland (NLS)

> > > Surveying the world of tomorrow -From digitalisation to augmented reality





Surveying the world of tomorrow –

Helsinki Finland 29 May – 2 June 2017

From digitalisation to augmented reality

Motivation for the project

- Topographic data from municipalities will have a significant role in the forthcoming National Topographic Database
- Potential of new mobile mapping methods, such as UAVs, for updating 3D topographic data in urban areas needs to be investigated
- Usage of UAVs have increased rapidly:
 - UAV regulations are not clear to all and they have significant impact on the usability
 - More knowledge of the UAV-photogrammetry is needed in order to understand the benefits and limitations of UAV-photogrammetry
 - Guidelines and general knowledge of UAV-based methods is needed!





Surveying the world of tomorrow -

Helsinki Finland 29 May – 2 June 2017

From digitalisation to augmented reality

Project questions:

- Can UAV-photogrammetry:
 - produce accurate- and reliable-enough data for municipality level 3D topographic data?
 - reduce manual labor in the field and provide cost-efficient map updating in urban areas?

Project goals:

- Evaluation of usability of UAV-based mapping in urban areas
- Produce preliminary guidelines for UAV-based 3D topographic data production





Surveying the world of tomorrow -

Helsinki Finland 29 May – 2 June 2017

From digitalisation to augmented reality

Overview of UAV-based 3D topographic data production

- 1. Planning phase
- 2. Measurement phase
- 3. Data processing phase





Surveying the world of tomorrow -

Helsinki Finland 29 May – 2 June 2017

From digitalisation to augmented reality

1 Planning phase

- General planning and measurement method decision
 - Geographcial area, required accuracy, accessibility ...
- Legislation and risk management
 - Local UAV-regulations
 - Population density
- Flight planning
 - Safety
 - Accuracy requirements, ground control points (GCPs)
 - UAV and sensor





Surveying the world of tomorrow -

Helsinki Finland 29 May – 2 June 2017

From digitalisation to augmented reality

2 Measurement phase

- Final decission of flight and its parameters
- Ground Control Generation
- Aerial imaging





Surveying the world of tomorrow -

Helsinki Finland 29 May – 2 June 2017

From digitalisation to augmented reality

3 Data processing phase

- Photogrammetric processing
- Accuracy Evaluation
- Vecotrizaton of data to a topographic data format





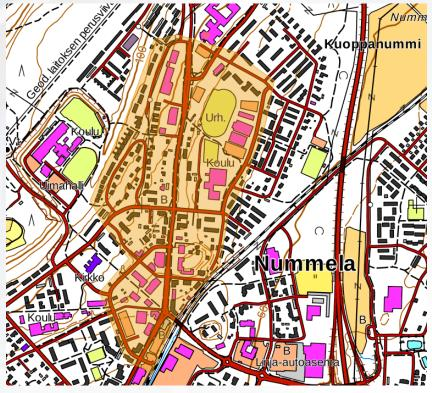
Surveying the world of tomorrow -

Helsinki Finland 29 May – 2 June 2017

From digitalisation to augmented reality

Test-case: Vihti, Finland (October 2016)

- Nummela center, 49 hectares
 - Densely populated area
 - Small airfield
 - Various building types







Surveying the world of tomorrow -

Helsinki Finland 29 May – 2 June 2017

From digitalisation to augmented reality

Planning I

- Finnish regulation by the Finnish Transport Safety Agency (Trafi)
- Risk assessment report & UAV manual
- Informing the airfield and creation of aviation warning (NOTAM)
- Notification / bulletin to residents
- Flight planning
 - Flight trajectories, Visual-line-of-sight (VLOS)
 - Lift-off / Landing site





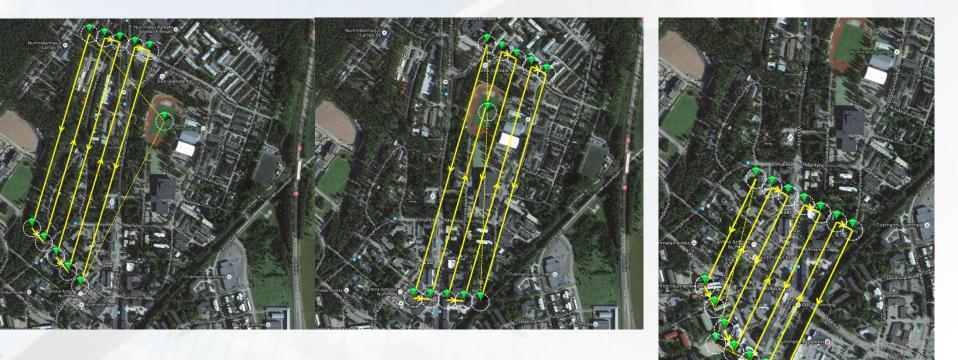
Surveying the world of tomorrow -

Helsinki Finland 29 May – 2 June 2017

From digitalisation to augmented reality

Planning II

• Flight plans: Three nadir imaging flights





Platinum Sponsors:



Trimble.

Surveying the world of tomorrow -

Helsinki Finland 29 May – 2 June 2017

From digitalisation to augmented reality

Measurements

- The UAV-system:
 - Tarot 960 foldable frame
 - 3DR Pixhawk with Arducopter
 - Approx. 6 kg
- Samsung NX500 RGB camera
- GCPs measured with Trimble R10
 VRS-RTK- GNSS system
- Fully sunny day







Surveying the world of tomorrow -

Helsinki Finland 29 May - 2 June 2017

From digitalisation to augmented reality

Data processing

- Processing using Pix4D
- Ground Sampling Distance (GSD): 2.93 cm
- Number of images: 1334
- Ground control Points (GCP) 10 kpl
 - RMSE: X 0.0021 m, Y 0.0014 m, Z 0.0015 m
- Image overlaps:
 - Forward overlap 90%
 - Sidelap 70%
- > 800 points / m²

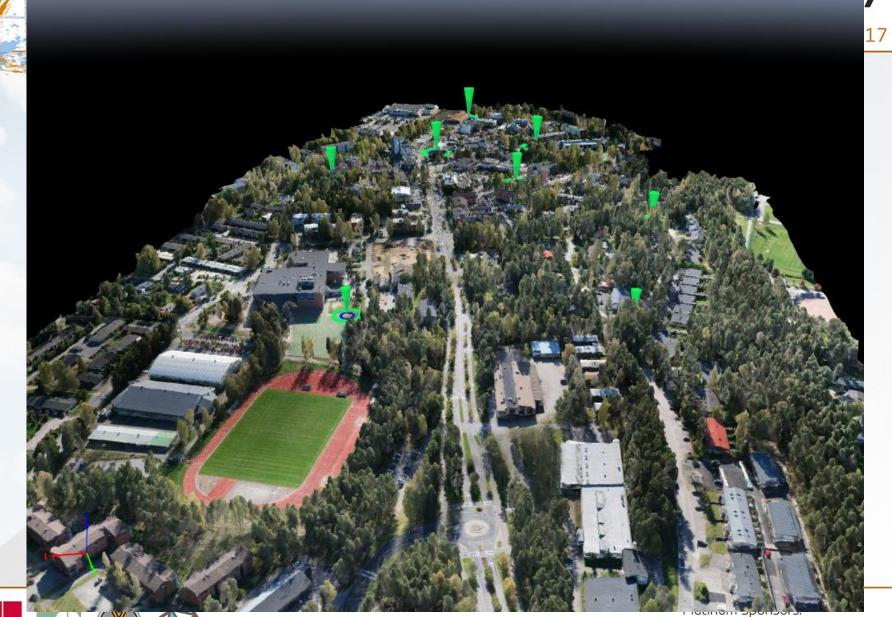














FIG







via aineistost**FIG** WORKING WEEK 2017

wuing the world of tomorrow - Helsinki Finland 29 (

Helsinki Finland 29 May – 2 June 2017

solution to augmented reality



Trimble

Surveying the world of tomorrow -

Helsinki Finland 29 May – 2 June 2017

From digitalisation to augmented reality

Vectorization

- Work has been concentrated on buildings and automatic methods
 - Automatic building vecotrization using TerraScan software (Terrasolid Ltd., Helsinki)
- There's a lack of automatic methods for others targets than buildings
 - Manual labor is still required a lot in the data vectorization





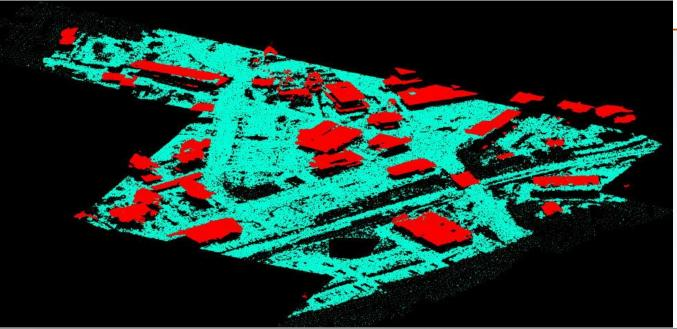
AS-aineiston automaattine Rikitter WEEK 2017 TerraScan


buildings

Surv

From

ground





Kuvat: Tomi Rosnell



FIGAutomaattin Mektor RXING WEEKTOR OF 17

Surveying the world of tomorrow - Helsinki Finland 29 May - 2 June 2017

Surveying the world of tomorrow -

Helsinki Finland 29 May – 2 June 2017

From digitalisation to augmented reality

Conclusions

- UAV-photogrammetry provides low cost tool for producing 3D topographic data in urban areas, especially when small areas are of concern
- Automated methods for point cloud vectorization needed
- The use of UAVs in topographic data production will increase
- UAV-based laser scanning will also increase as the sensors are getting smaller and prices are going down





Surveying the world of tomorrow -

Helsinki Finland 29 May – 2 June 2017

From digitalisation to augmented reality

Kiitos! Questions?

- Contact details:
- olli.nevalainen@nls.fi

KMTK

Kansallinen Maastotietokanta DroneFINLAND Ilmasta näkee paremmin – smarter aerial sensing

> Dronefinland: dronefinland.fi





