CORS USAGE FOR GPS SURVEY IN GREATER ACCRA REGION: ADVANTAGES, LIMITATION & SUGGESTED REMEDIES (9178)

Sebastian BOTSYO, Bernard BORKETEY BORTEI and John AYER

Key words: Continuously Operating Reference Stations (CORS), homogeneity, International Terrestrial Reference Frame (ITRF), beacons, Professional Surveyors.

SUMMARY

The use of Continuously Operating Reference Stations (CORS) enables surveyors to differentially correct static GPS measurements acquired with a single receiver after they return from the field by referring to the selected base stations selected from a network of continuously operating reference stations. Continuously operating reference stations (CORS) are designed to support the broad spectrum of post-processed, relative Global Positioning System (GPS) techniques and applications. In addition to enhancing geospatial positioning applications of CORS data include the critical role in defining the nation's geodetic reference system. Again with the establishment of a coordinated system of CORS, an Online Positioning User Service can become available for processing in single positioning mode to provide corresponding accurate and homogeneous positional coordinates. The Survey and Mapping Division of Ghana has established four (4) Continuously Operating Reference Stations (CORS) in the Greater Accra, Ashanti, Western and Brong-Ahafo Regions respectively to provide a Basic CORS network in accordance with the International Terrestrial Reference Frame (ITRF). However, most Surveyors continue to reference their works in these regions on ground survey beacons that have been coordinated and adjusted by variable survey methods that obviously makes homogeneity of data unpredictable. This study explores the existing CORS network particularly the Greater Accra CORS to know the extent of its usage for GPS surveys in Ghana and to determine its usefulness in ensuring uniform and homogenous data collection. Professional Participatory (interviews) technique was used coupled with differential GPS field observations with the CORS as reference in one case and ground control stations as reference in the other case in making relatively conclusive analysis. Test results show that, GPS field survey of an approximate range of 23 km away from the Accra CORS yields an average positional change in Northings and Eastings of -0.7, -0.2 metres. Beyond a range of 25 km from the Accra CORS the average positional change in Northings and Eastings are -1.2m, -0.2m. 39% of Geomatic professionals are aware of the availability of COR stations in Greater Accra, 61% are unaware, 28% are aware and users of the Accra CORS whereas 11% are aware but non-users of the Accra COR station. Of all users sampled, 17.5% are Regular and Frequent users of the Accra COR station and 10.5% are occasional or seldom users. The results show that the Accra CORS is vital to ensuring a uniform homogenous GPS data. However, very few people are using it due to low public awareness of the usefulness of the CORS among Professional Surveyors and other users, and

Cors Usage for GPS Survey in Greater Accra Region: Advantages, Limitation & Suggested Remedies (9178) Sebastian Senyo Botsyo, John Ayer and Bernard Borketey Bortei (Ghana)

a cumbersome, bureaucratic nature in CORS data acquisition for post-processing and RTK GPS surveys.

CORS USAGE FOR GPS SURVEY IN GREATER ACCRA REGION: ADVANTAGES, LIMITATION & SUGGESTED REMEDIES (9178)

Sebastian BOTSYO, Bernard BORKETEY BORTEI and John AYER

1. RESEARCH PROBLEM

Ghana's control network is bedeviled with the issue of non-closure of survey works on some controls in certain parts of the country due to varying methods used in establishing them as part of the control network of the country. This poses great threat to geospatial data in Ghana which may produce overlaps leading to litigations and uncertainties. To ensure homogeneity in surveys may require the establishment of new refined controls that are homogeneously adjusted. The current use of GPS for most surveys has provided the impetus for developing a new homogeneous three dimensional framework that will support differential GPS surveys in Ghana. The established Continuously Operating Reference Stations (CORS) can aid as a starting point to obtaining a country-wide homogeneous framework for all surveys in Ghana. Invariably, even though a few of such CORS are in existence, their knowledge is considerably low among potential users making patronage and exploitation very low. In this research, we seek to investigate the merits and limitations of the system and suggest remedies to factors militating against the use of the Accra CORS.

1.2 Aims and objectives

The main aim of the project is to explore the use of CORS for GPS survey in Greater Accra.

Specific Objectives include:

- To identify the advantages of CORS for GPS survey.
- To investigate the limitations of CORS for GPS survey
- To suggest solutions/remedies of problems in CORS usage for GPS survey.

1.3 Study area

The study area is limited to a 25 km. Radius around the Accra CORS station in the Greater Accra Region. The Greater Accra Region of Ghana (Figure 3.1) is the smallest of all the ten administrative regions in the country. It is situated in the south-central part of Ghana and lies between latitudes 5° 30' North and 6° 03' North and longitudes 0° 30' West and 0° 35' East. It shares borders with the Eastern Region to the north, the Volta Region to the east, on the south by the Gulf of Guinea and Central Region to the west. It has a coastline stretching from Kokrobite in the west to Ada in the east. The region covers an area of about 3,245 square km. It is the second most populated region, after the Ashanti Region, with a population of almost 3 million. The Greater Accra Region currently harbours the seat of government in Accra.

Cors Usage for GPS Survey in Greater Accra Region: Advantages, Limitation & Suggested Remedies (9178) Sebastian Senyo Botsyo, John Ayer and Bernard Borketey Bortei (Ghana)

The Region is predominantly a low-lying undulating coastal plain with heights scarcely reaching more than 250 feet above sea level except where the topography is broken by hills. On the north -eastern part of the region are the shai Hills which rise to about 1,000 feet. On the western end are the rounded low hills of between 400-500 feet found on the Togo series and the Cape Coast formations. A section of the Akwapim Ranges intrudes into the eastern half of the region with heights rising to about 700 feet.

The vegetation of the region is of the coastal savanna grassland type but occurring here and there within the savanna are thickets of forests along the stream courses and mangrove and swampy vegetation along the coastal lagoons. Along the piedmont of the Akwapim Ranges at the north-western section of the region can be found a gallery of forests and remnants of high forest vegetation.

The location of Accra and Tema in the region has made Greater Accra the industrial centre of the country. The region boasts of more than 200 major manufacturing industrial establishments which include an oil refinery mostly located in Accra and Tema. For this reason the region consumes about 46.5% out of the total electricity generated in the whole country. Accra and Tema are also the largest market area for the country's manufactured products.

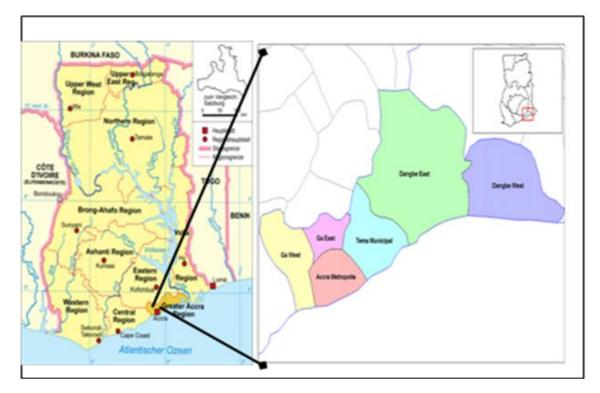


Figure 2: The Study Area (Greater Accra Region)

Cors Usage for GPS Survey in Greater Accra Region: Advantages, Limitation & Suggested Remedies (9178) Sebastian Senyo Botsyo, John Ayer and Bernard Borketey Bortei (Ghana)

2. MATERIALS USED

Materials used in this study include:

- i. The Accra CORS used as reference for field GPS survey.
- ii. Geodetic GPS receivers and processing software.
- iii. Structures Questionnaires and Interviews.
- iv. AutoCAD and ArcGIS for drawing and analyzing results

2.1 Coordinate systems used

Projected Coordinate System: - Accra_Ghana_Grid (based on War Office spheriod)

3. METHODOLOGY

In this research, the use of questionnaires was deployed in conjunction with field observation (GPS observation using the CORS as the base station). A purposive sampling technique was used in questionnaire administration and feedback and vital information from the questionnaires were obtained and analyzed. The methodological steps is described in figure 3.2 and described below.

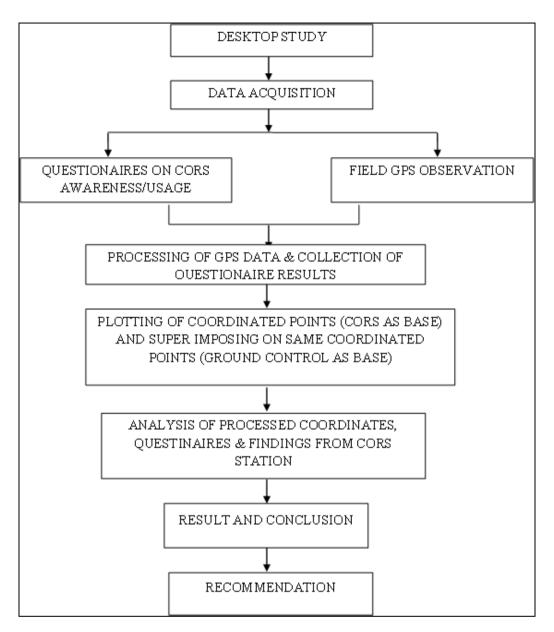


Figure 3.2: Research Methodology Flowchart.

3.1 Desktop study

This involves assembling requisite materials needed for the project and a careful planning of questionnaire design and acquisition of field GPS data.

3.2 Questionnaires

The questionnaires were tailored towards getting enough information about the use of the Accra CORS established by the survey department of Ghana situated in 37. As such, the

Cors Usage for GPS Survey in Greater Accra Region: Advantages, Limitation & Suggested Remedies (9178) Sebastian Senyo Botsyo, John Ayer and Bernard Borketey Bortei (Ghana)

target groups were Geospatial data collectors therefore a purposive sampling approach was used in addition to structured questionnaire. The head of the GRN section and a staff were also interviewed.

3.3 Field GPS Observation

The field observation was performed based on the approved and frequently used differential positioning technique in Ghana. This technique was undertaken in post-processing mode. GPS data were acquired from different locations in Accra that are considerably within the CORS range. This range encompasses areas for which survey works are mostly done for cadastral plans preparation for title registration.

This is to test the results of processed GPS data using the CORS as reference station against the results gotten from processed GPS data using other ground controls as reference which in actual fact is still accepted by the Survey Department of Ghana. Most of these GPS survey works were carried with different survey instruments such as the Sokkia single frequency GPS, Ashtech single frequency GPS and the Topcorn dual frequency GPS.

After field data were acquired, a formal request was sent to the Accra GRN station on the 12TH day of April, 2016 requesting for reference data needed to process the field data on specific field observation dates. It is noteworthy that the CORS data was granted on the 25TH of April 2016 which is 13 clear days after the request was placed for it.

3.4 Data processing

The processing was done post-processed and was carried in two instances. The first processing was processing of the field data with the specific GPS brand of software where the ground control was used as reference in which the results were used to prepare cadastral plans. The second processing was processing of the field data with the GNSS 3.80 software where the COR station was used as reference. For compatibility reasons, the GPS field data was converted into Receiver Independent Exchange Format (RINEX) which is a data interchange format for raw satellite navigation system data using tools in the specific brand of GPS software so as to have all data in the same format for processing with single GNSS software.

3.5 Plotting

The post-processed coordinates of the various GPS field observation were plotted for a graphical appreciation and analysis. AutoCAD 2010 was used to plot the coordinates post-processed from both ground control as reference in one case and the CORS as reference in the second case. ArcGIS 10.2 was also used to add a more graphical touch to the AutoCAD drawing and present the opportunity to do good analysis. The results of the plotting are shown in chapter four.

Cors Usage for GPS Survey in Greater Accra Region: Advantages, Limitation & Suggested Remedies (9178) Sebastian Senyo Botsyo, John Ayer and Bernard Borketey Bortei (Ghana)

4. RESULTS AND ANALYSIS

This chapter presents and discusses the results obtained in the study. The discussions focuses on the positional reliability of the Accra CORS data for post-processing differential GPS survey in Greater Accra region of Ghana. This analysis is done relative to field GPS data for post-processing differential GPS survey in Greater Accra where controls are used as references.

4.1 Field gps data processing (ground control reference)

The reference coordinates used for the various survey works are based on the Ghana Grid system and shown in table 3.1.

LOCATION (DATE)	GPS INSTRUMENT	SOFTWARE	GROUND REFERENCE & CLOSURES USED
Domiabra (24th March, 2016)	Ashtech Locus Single frequency	Ashtech Solutions 2.60	SGGA 905 98 3 SGGA 905 98 2
Ablekuma and Obakrowa (25th March, 2016)	Ashtech Locus Single frequency	Ashtech Solutions 2.60	SGGA 7 91 724 SGGA 7 91 640
Achiaman (28th March, 2016)	Topcorn Hyper Lite Plus Dual frequency	Topcorn Tools 8.2.3	SGGA J799 14 4 SGGA J799 14 5
Bortianor (29th March, 2016)	Sokkia single frequency	Spectrum survey 3.22	SGGA 905 98 3 SGGA 905 98 2
Doblo Gonno	Dual frequency Topcorn Hyper Lite	Topcorn Tools 8.2.3	SGGA J799 14 4

Table 4.1: GPS field Observation Controls Information

(30th March, 2016)	Plus	SGGA J799 14 5

4.2 Results from questionnaires

A total number of 30 questionnaires were administered out of which 28 were received back. The categorization of sampled respondents includes private Professional surveyors in the Ghana Institution of Surveyors (GhIS). Figure 3.2 shows a chart of Users and Non users of the Accra CORS from respondents.

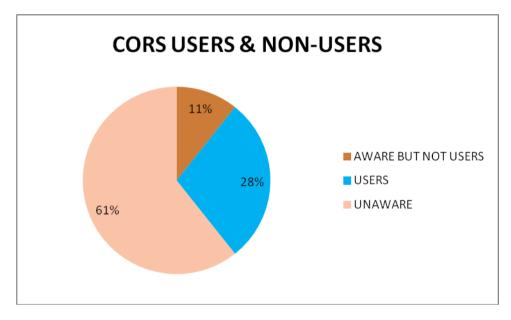


Figure 3.2: Users and Non-Users of the Accra CORS

The results show that:

- 61% professionals are unaware of COR stations availability in the Greater Accra for GPS survey works and other GNSS applications at all.
- 39% professionals are aware of COR stations availability in the Greater Accra for GPS survey works and other GNSS applications.
- 28% professionals out of 39% of those who are aware from the collated answered questionnaires, have used the COR stations for their GPS surveys.
- Similarly 11% of these 39% professionals who are aware of the COR station, are outright non-users for any of their GPS survey works.

Cors Usage for GPS Survey in Greater Accra Region: Advantages, Limitation & Suggested Remedies (9178) Sebastian Senyo Botsyo, John Ayer and Bernard Borketey Bortei (Ghana)

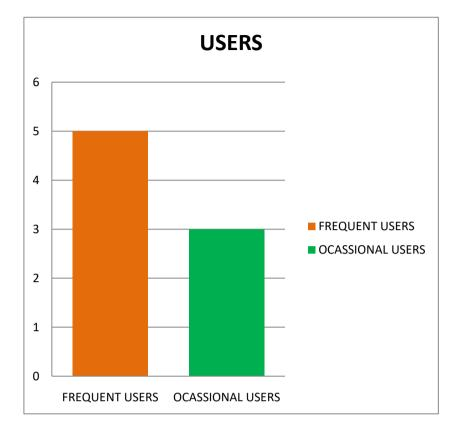


Figure 3.3 is a bar chart showing frequent and Occasional users of the CORS.

Figure 3.3: Users of the Accra CORS

- Regular/Frequent users of the Accra COR station constitute 17.5% out the total number users. These professional surveyors use it to carry out most of their survey works within the allowable threshold of 100km further from any CORS within Greater Accra Region.
- A sizeable 10.5% of those interviewed seldom uses the Accra GRN or any other COR station in Greater Accra because they are either not aware of the availability of COR or they do not know the functional capability of COR station in their various GPS survey works.

Some of the general comments made by some of these professional surveyors who are either aware and does not use CORS include:

- The Lack of adequate and sufficient publicity from the Survey Department about the usefulness of the COR station in GPS surveys.
- The lack of alternate power generating plant for the Accra COR station giving rise to loss of reference data at times when they are most needed.

Cors Usage for GPS Survey in Greater Accra Region: Advantages, Limitation & Suggested Remedies (9178) Sebastian Senyo Botsyo, John Ayer and Bernard Borketey Bortei (Ghana)

- The cumbersome, bureaucratic and time wasting nature of the managers of the COR station compelling them to give preference to the readily available ground control station for their GPS surveys.
- The unavailability of a quick mechanism of obtaining such reference data without coming to the Survey Department.
- Some also raised issues of not being abreast with the technological advancement and therefore find it difficult to do the data processing on their own. They therefore rely on other professionals to get their GPS survey works processed and most of the time, these reliant professional are not always available to help them hence the need to resort to the use of ground controls which is relatively faster for data post-processing.

4.3 Positional differences in proccessed coordinates by the differing bases

The differences in the coordinates obtained through the use of CORS data for differential GPS positioning as against using other ground controls is shown in Table 3.2

POINT ID (INSTRUMENT TYPE)	PROCESSED FIELD DATA (GROUND CONTROL AS BASE)		PROCESSED FIELD DATA (CORS AS BASE)		POSITIONAL DIFFERENCES	
	Northings (X)	Eastings (Y)	Northings (X)	Eastings (Y)	ΔΧ	ΔΥ
ACCRA GRN (CORS)			334375.516	1197017.218		
ASHTECH LOCUS SINGLE FREQUENCY	24.283 km from CORS	DOMIABRA				
AA1	341024.842	1117631.361	341024.842	1117631.361	1.685	9.635
AA2	341028.585	1117531.935	341028.585	1117531.935	1.424	9.481
AA3	341095.641	1117533.021	341095.641	1117533.021	-3.892	-0.930
AA4	341096.048	1117633.477	341096.048	1117633.477	-3.893	-0.929
				AVERAGE	-2.724	-5.245
	25.064 km from CORS	DOMIABRA				

Table 3.2: Positional differences in coordinates

			1		1	1
BB1	342743.500	1115214.763	342743.500	1115214.763	-3.892	-0.895
BB2	342690.289	1115210.222	342690.289	1115210.222	-3.894	-0.896
BB3	342764.782	1114975.073	342764.782	1114975.073	-3.899	-0.894
BB4	342885.557	1115025.850	342885.557	1115025.850	-3.897	-0.895
BB5	342841.744	1115146.757	342841.744	1115146.757	-8.837	-1.140
BB6	342777.673	1115120.370	342777.673	1115120.370	-8.835	-1.136
				AVERAGE	-5.542	-0.976
	24.523 km from CORS	DOMIABRA				
CC1	344189.616	1117064.865	344189.616	1117064.865	-3.833	-0.844
CC2	344163.128	1117159.859	344163.128	1117159.859	-3.834	-0.847
CC3	344085.831	1117124.411	344085.831	1117124.411	-4.347	-1.494
CC4	344134.309	1117035.338	344134.309	1117035.338	-4.313	-0.406
				AVERAGE	-4.082	-0.898
	22.887 km from CORS	DOMIABRA				
DD1	314964.621	1124439.925	314964.621	1124439.925	-5.381	2.450
DD2	315002.692	1124352.591	315002.692	1124352.591	-5.412	2.747
DD3	315070.034	1124370.915	315070.034	1124370.915	-4.699	-1.362
DD4	315028.131	1124462.726	315028.131	1124462.726	-4.386	-1.287
				AVERAGE	-4.970	-1.962
ASHTECH LOCUS SINGLE FREQUENCY						
	14.989 km from CORS	ABLEKUMA & OBAKROWA				
A1	346536.019	1149260.934	346536.019	1149260.934	-0.528	-2.422
A2	346605.795	1149266.080	346605.795	1149266.080	-0.479	-2.900

					1	
A3	346596.456	1149378.354	346596.456	1149378.354	-0.421	-1.579
A4	346526.666	1149366.674	346526.666	1149366.674	-0.421	-1.573
				AVERAGE	-0.462	-2.119
	25.317 km from CORS	ABLEKUMA & OBAKROWA				
B1	363645.338	1119182.473	363645.338	1119182.473	3.708	-2.862
B2	363742.588	1119252.906	363742.588	1119252.906	3.803	-2.197
B3	363710.617	1119310.294	363710.617	1119310.294	3.803	-2.195
B4	363582.798	1119212.098	363582.798	1119212.098	3.706	-2.863
				AVERAGE	3.755	-2.529
TOPCORN HYPER PLUS DUAL FREQUENCY	22.187 km from CORS	ACHIAMAN				
AB1	374559.840	1136247.685	374557.760	1136247.624	-2.080	-0.061
AB2	374519.465	1136186.392	374518.617	1136187.196	-0.848	0.804
AB3	374423.158	1136232.384	374421.516	1136228.790	-1.642	-3.594
AB4	374465.626	1136283.076	374462.584	1136286.294	-3.042	3.218
AB5	374504.363	1136346.085	374500.653	1136345.095	-3.710	-0.990
AB6	374597.314	1136308.007	374595.235	1136306.692	-2.079	-1.315
				AVERAGE	-2.234	-1.664
SOKKIA STRATUS SIGLE FREQUENCY	22.727 June from	DODTIANOD				
	22.737 km from CORS	BORTIANOR				
P1	307082.107	1127594.411	307082.107	1127594.411	-2.862	-0.953
P2	30959.575	1127531.412	306959.575	1127531.412	-2.201	1.174
P3	307003.661	1127445.281	307003.661	1127445.281	-2.085	-0.521

P4	307129.440	1127503.380	307129.440	1127503.380	-2.229	-0.688
				AVERAGE	-2.344	-0.834
TOPCORN HYPER PLUS DUAL FREQUENCY	24.948 k from CORS m					
		DOBLO GONNO				
PP1	374386.771	1125530.940	374382.590	1125531.970	-4.181	1.030
PP2	374385.860	1125446.937	374195.437	1125509.936	-9.061	0.510
PP3	374204.498	1125509.426	374200.198	1125465.245	0.055	2.075
PP4	374200.143	1125463.170	374381.071	1125447.712	-4.789	0.775
				AVERAGE	-4.522	1.098

4.4 Composite plans of results

Figure 3.4 and Figure 3.5 shows composite plans from results obtained using CORS and from other ground controls within distances less than 25 kilometers from the CORS.

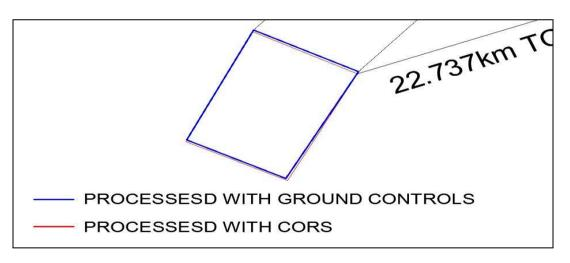


Figure 3.4: Single Frequency (approximately 23km from CORS, Bortianor)

Cors Usage for GPS Survey in Greater Accra Region: Advantages, Limitation & Suggested Remedies (9178) Sebastian Senyo Botsyo, John Ayer and Bernard Borketey Bortei (Ghana)

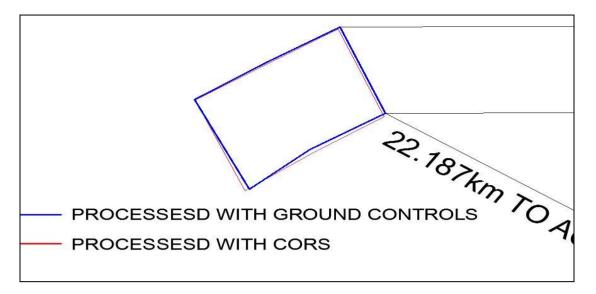


Figure 3.5: Dual Frequency (approximately 23km from CORS, Achiaman)

From the results of observations taken approximately 23 kilometers range away from the Accra COR station, results showed that an average of **-2.344 feet** change in Northings and **-0.834** feet change in Eastings was obtained for Bortianor with a single frequency Sokkia Stratus GPS with an occupation time of 20 minutes. Likewise an average of **-2.234 feet** change in Northings and **-1.664 feet** change in Eastings was obtained for Achiaman using the a dual frequency Topcon hyper plus GPS with an occupation time of 4 minutes. Comparatively, both Northings and Eastings shows a remarkable similarity in change in Northings and a slight difference in the change in Eastings. The changes are relatively minimal and acceptable for preparation of cadastral plans in conformity with the standards of GPS surveys in Ghana as stipulated by the Technical Guidelines of Survey in Ghana. This gives room to say that even with an increased occupation/observation time within such a range away from the Accra COR station, finer results are bound to be achieved which makes the Accra COR station very good to use for GPS survey works in cadastral plan preparation and other GPS survey related works over such a distance.

Figure 3.6 and 3.7 shows composite plans for distances at approximately 25 kilometers from the Accra CORS.

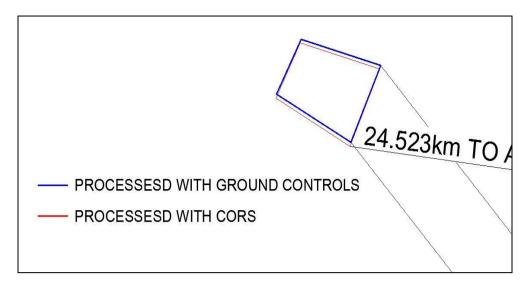


Figure 3.6: Single Frequency (approximately 25km from CORS, Domiabra)

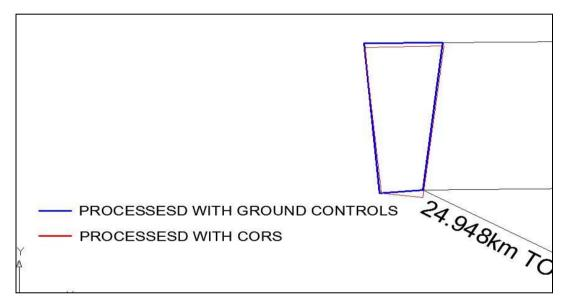


Figure 3.7: Dual Frequency (approximately 25km from CORS, Doblo Gonno)

From the results obtained at approximately 25 kilometers away from the Accra COR station, an average of **-4.082 feet** change in Northings and **-0.898 feet** change in Eastings was obtained for Domiabra with a single frequency Ashtech Locus GPS with an occupation time of 25 minutes. Likewise an average of **-4.522 feet** change in Northings and **1.098 feet** change in Eastings was obtained in Doblo Gonno using the a dual frequency Topcon hyper plus GPS with an occupation time of 5 minutes. Comparatively, both Northings and Eastings shows a remarkable similarity in change in Northings and a slight difference in the change in Eastings for both single and dual frequency GPS observations. The changes are relatively minimal in

Cors Usage for GPS Survey in Greater Accra Region: Advantages, Limitation & Suggested Remedies (9178) Sebastian Senyo Botsyo, John Ayer and Bernard Borketey Bortei (Ghana)

the in Easting as compared to the change in Northings. However, this presents the opportunity to say that even with an increased occupation/observation time within an approximate 25 kilometers range away from the Accra COR station, finer results are bound to be achieved which makes the Accra COR station very good to use for GPS survey works in cadastral plan preparation and other GPS survey related works even over such a distance.

It is identified that, over a range of either 23km or 25km away from the Accra CORS, there is a consistent change in the position relative to positions processed using ground controls as base and in as much as these positions of points are safe for the preparation of cadastral plans accepted by the Survey Department, the CORS can also be used in that regard as well. Mindfully, the Accra COR station was established with a range of 100 km for any GPS survey undertaken. Since Accra is not beyond 26 km, then all GPS survey in Accra can be carried out using the Accra CORS as base. Based on such results, the CORS station can guarantee a system of homogenous and consistent coordinates which the using the ground controls as base may not guarantee. As GPS usage with respect to ITRF also guarantee plate tectonic movement detection and compensation, in case of any future shifts in coordinate systems GPS surveys conducted with the COR station as a reference could accommodate and ascertain such shifts which cannot be guaranteed in the case of using the ground controls as base.

CONCLUSION

The study aimed at exploring the use of CORS for GPS survey in Greater Accra through participatory/interview analysis coupled with Field GPS survey of some parts of the capital city of Accra.

The research questions that this study seeks to uncover in relation to the findings from this research includes:

What are the advantages of CORS usage for GPS survey?

The first obvious answer to this question is the fact that the CORS guarantees a homogeneous differentially corrected coordinates from GPS observations in addition to acting as a Control framework. It was also determined that positional differences though at times minimal existed between results processed using the CORS and those from existing ground controls for which observations have been made about their non-homogeneity. The results showed changes in the Northings and Eastings for both single and dual frequency as **2.344 feet,-0.834feet and 2.234feet,-1.664feet** respectively over an approximate range of 23km away from the Accra COR station. It goes further to show that over an approximate distance of over 25 km away from the Accra COR station, the change in Northings and Eastings of both single and dual frequency observations are **-4.082feet, -0.898feet** and **-4.522feet, 1.098feet** respectively.

Cors Usage for GPS Survey in Greater Accra Region: Advantages, Limitation & Suggested Remedies (9178) Sebastian Senyo Botsyo, John Ayer and Bernard Borketey Bortei (Ghana)

What are the limitations of CORS usage for GPS survey?

The results gathered from the questionnaires raised concerned limitations about the Accra COR station including:

- The lack of a backup battery system or energy generating system as a stand-by for the Accra COR station. This poses serious limitation in the collection of reference data for post processing of field data.
- The Lack of adequate and sufficient publicity from the Survey Department about the existence, operationality and usefulness of the COR station in GPS surveys.
- The cumbersome, bureaucratic and time wasting nature of the managers of the COR station compelling to give preference to the readily available ground control station for GPS surveys.
- The more time needed to be spent on the observation time at any range of 12 km away from the Accra COR station as gathered through the questionnaires/ interviews from personnel responsible for managing the Accra COR station.
- The unavailability of a ready system of transmitting reference data to users say by text or through the internet.

How can we remedy problems posed by using CORS for GPS survey?

This objective is highly imperative to the success and sustainability of the Accra CORS. Some of the suggestions to remedy problems posed by using the Accra COR station include:

- A shift of focus into giving adequate publicity of the Accra CORS at various levels ranging from the Ghana Survey Department, Ghana Institution of Surveyors (GhIS) and the Licensed Surveyors association.
- Making the Accra COR station more efficient by mobilizing capital and providing needing resources such as radio receivers and other technological equipment capable of enabling real time processing of GPS data.
- Setting up a more organized and concrete unit equipped with more expertise that will facilitate a quick response to CORS reference data to drive surveyors to explore it usage in their GPS survey works.
- Mobilizing resources to establish an ultra-modern power generating plant to assist in the reference data recording process in a non-stop fashion to make data available at any time, any day and every day.

Cors Usage for GPS Survey in Greater Accra Region: Advantages, Limitation & Suggested Remedies (9178) Sebastian Senyo Botsyo, John Ayer and Bernard Borketey Bortei (Ghana)

REFERENCES

- Afrifa, Akwasi Acheampong, (June, 2008). Developing a Differential GPS (DGPS) Service in Ghana. Kwame Nkrumah University of Science and Technology, Kumasi College of Engineering, Department of Geomatic engineering.
- Ali I. Naibbi, Samir S. Ibrahim (2014). An Assessment of the Existing Continuously Operating Reference Stations (CORS) in Nigeria: An Exploration Using Geographical Information System (GIS), Unublished Thesis. Department Geography University of Portsmouth, Portsmouth, UK.
- Ayer J, C Fosu (2008). Map Coordinate Referencing and the use of GPS datasets in Ghana.
- Journal of Science and Technology, Vol. 28, No. 1, April 2008 6.
- Yaw Poku-Gyamfi and Torben Schueler, (May 2008), RENEWAL OF GHANA'S GEODETIC REFERENCE NETWORK
- Poku-Gyamfi Y, G. W Hein (2006). Framework for the Establishment of a Nationwide Network for GNSS – A cost Effective Tool for Land Development in Ghana.
- Leick, A. (2004). GPS Satellite Surveying, third Edition, 2004, 435 pages, J. Wiley & Sons, ISBN 0-471-05930-7

BIOGRAPHICAL NOTES

Sebastian Botsyo is a very determined practical person with the ability to learn new skills quickly. He possesses enthusiasm, versatility and enjoys working well as part of a team, yet he is equally at ease working on his own initiative. He was born in Hohoe in the Hohoe District of the Volta Region of Ghana. He currently lives in Olympia, La in the Accra Metropolitan District of the Greater Accra Region of Ghana. He studied pure science at Adidome Senior Secondary School from 1994 to 1996 and continued with the study of basic education at St. Francis Teacher Training College in Hohoe from 1999 to 2002. He also studied Surveying and Mapping in Ghana School of Surveying and Mapping (GSSM) in Accra from 2003 to 2006 and proceeded to pursue Geo-Informatics with specialization in Geographic Information System(GIS Operations) from 2011 to 2012. He is also offered BSC in Geomatic Engineering from Kwame Nkrumah University of Science and Technology. He is currently offering MPHIL in Geographic Information Systems from Graduate School of Kwame Nkrumah University of Science and Technology. He is a Technical Instructor and Geomatic Engineer at GSSM. He gives instruction on Surveying and Mapping principles and practical use of Theodolites, Total Station, Leveling Instrument and Global Positioning System (GPS), Geographic Information Systems (GIS),

Cors Usage for GPS Survey in Greater Accra Region: Advantages, Limitation & Suggested Remedies (9178) Sebastian Senyo Botsyo, John Ayer and Bernard Borketey Bortei (Ghana)

Supervision of field practical in outstations, Production of cadastral plans for registration and anything related to land surveying. He is a professional member of Ghana Institution of Surveyors (GHIS), a Planning Committee member of the Annual Seminar for the Land Surveying Division of GhIS for 2013. He attended the FIG Working Week 2013 in Abuja, Nigeria and the FIG Congress 2014 in Malaysia.

CONTACT

Surv. Sebastian Botsyo (MGhIS) Ghana School of Surveying and Mapping P. O. Box CT903 Cantonments, Accra Ghana +233 24 171027, E-mail: kwasisesebot@gmail.com sesebot@yahoo.com