

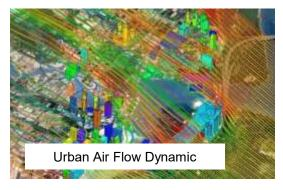
# Role of Singaporean Surveyors in the Digital World






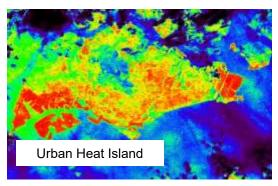
## What is Surveyor's Role in these Areas?



















Sensors Network



#### Do we need Transformation?

Disruption
Ahead

- National vision smart nation, sustainable development and resilient city
- Emerging Innovation and Disruption disruptive technology, artificial intelligent (AI), mobile devices, cloud technology, internet of things (IoT), big data analytics
- Challenges ageing profile, climate change




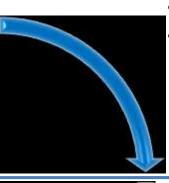
Digital Transformation



#### **Geomatics Framework**

- Establish and maintain survey reference system
- Define accuracy
- Deploy capturing technology





- Produce fundamental datasets
- Develop data models
- Develop and deploy modelling techniques and workflow



- Participate in solutionir
- Provide data services
- Create new thematic datasets



- Manage and maintain GIS and Database
- Detect changes and manage updating

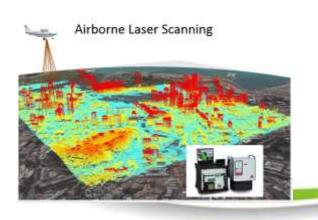


### Modelling of the Real World

Better maps and datasets

 <u>Faster</u> in capturing, processing, modelling and presentation

- Cheaper in everything
- More maps in digital format













# Digital Reality

