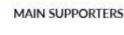


- 1) Social Tenure Domain Model on 3D-diorama
- 2) 3D-Landscape for residential consensus
- 3) Drone, UAV, Helicopter and Satellite photogrammetry on 3D CAD system









PLATINUM SPONSORS





1. Consensus making approach of social tenure domain model 1.1 Land Administration Domain Model vs. Social Tenure Domain Model

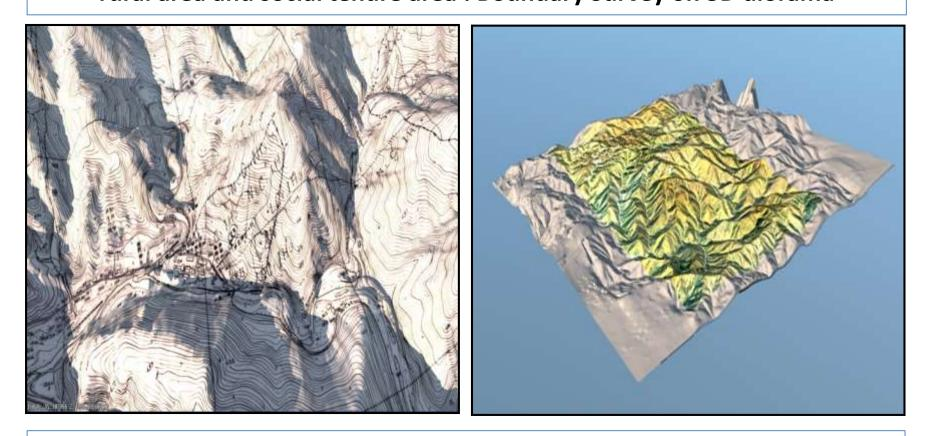
* Christiaan Lemmen of the University of Twente says "Land Administration Systems (LASs) provide the infrastructure for implementation of land polices and land management strategies in support of sustainable development.

* This infrastructure includes a legal framework, institutional arrangements, processes, standards, land information, management and dissemination systems, and technologies required to support the allocation, markets, valuation, control of use and development of interests in land.

*Moreover, it can be observed that existing land administration systems have limitations because of the fact that informal and customary tenures cannot be included in these registrations.

- Existing land administration systems require to include **all existing types of social tenures**, on which most of register rights and claims are based , and different from individual free hold.
- \Rightarrow Consensus making approaches from technological point of views
- \Rightarrow Social tenure domain model oriented 3D/ 4D landscape mappings
- \Rightarrow Google Map/ Earth like approaches on 3D-CAD viewing display

1.2 Cadastral 3D mapping for consensus making approach rural area and social tenure area : Boundary Survey on 3D diorama




In 3D image modeling, social tenure area is also large size area for mapping, and the products, 3D map, 3D-diorama and 3D models on 3D-CAD system are administrative tools for cadastral survey.

1.3 Historical Reality of land ownership Consensus making approach for Social Tenure



Fig. 3. 3D-displays without and with Glasses

3D image modeling as Historical Reality : 4D-IMA 2.0 Physikalischer Atlas zu KOSMOS: A.v. Humboldt (1850)



" ATLAS: Heinrich Berghaus : Physikalischer Atlas zu Alexander von Humboldt, KOSMOS, Entwurf einer physischen Weltbeschreibung"

3D image modeling as Historical Reality of the land and landscape 2.1 Historical maps on the CAD-Globe

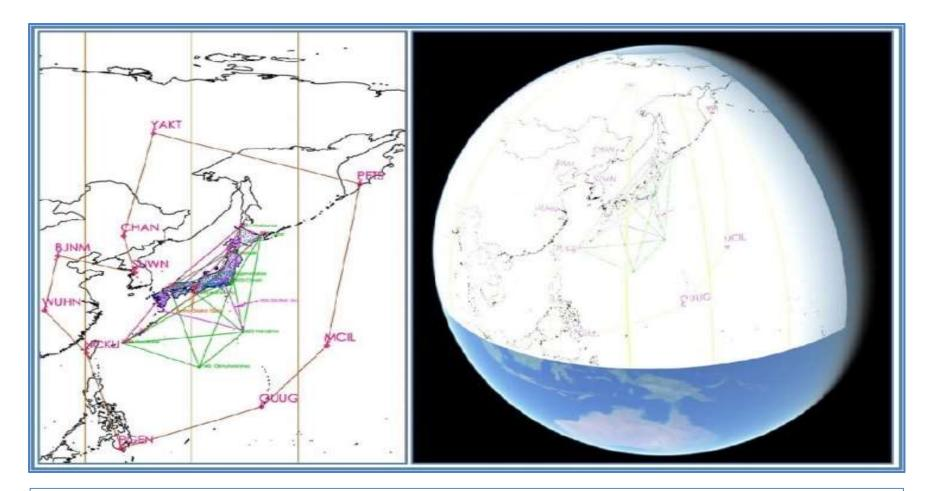


Fig.1. International G_{NSS} Service-Japan Network on AutoCAD Infraworks

2.2 3D mapping : Satellite Surveying (PEGASUS)




Fig. Map projection and Satellite Surveying

2.3 Historical aerial photos and 3D Image Modeling on 3D-CAD system

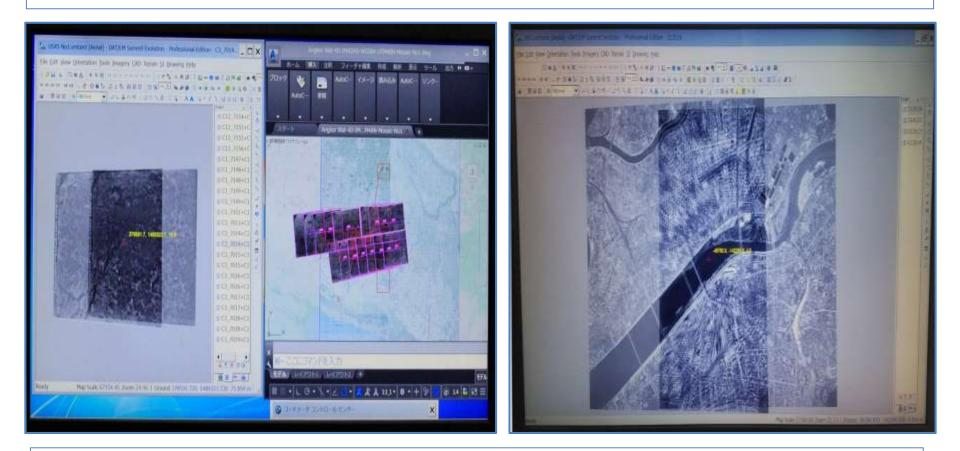


Fig. 2. Summit - Civil3D model : Angkor Wat 1945 and Osaka 1971

2.4 Satellite Photogrammetry

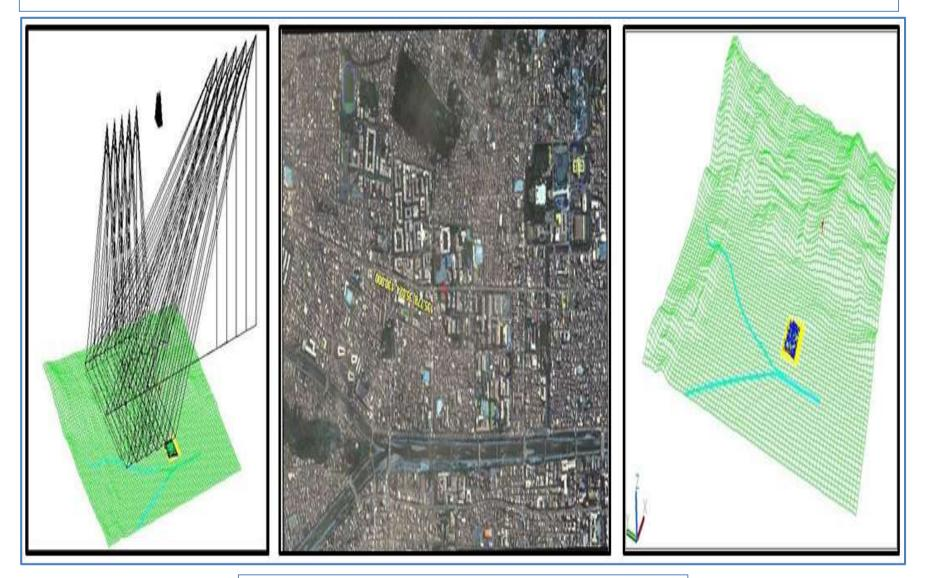


Fig. 7 Satellite Photogrammetry

2.5 Drone Photogrammetry Kalimantan, Indonesia (2018)



Fig.4 Kalimantan/Indonesia DJI Phantom 4 / Flight control Drone tutorial course / Boat yard/ Start flying/ during flight

2.6 3D mapping : One step parcel cadastral mapping for Real Property Registration Act based Maps



PEGASUS Meister (TS and GNSS – 3D CAD system)

3.1 Drone Photography and Photogrammetry

: Drone photography or UAV(Unmanned Aviation Vehicle) as leading engine of photogrammetry

Reducing the following restrictions

and Expanding the feasibilities.

1) Unmanned and auto controlled capability

, with viewing like a bird

2) Easy to learn and to go operations

for un-experienced photogrammetrist

3) Application oriented usage

, for forestry, disaster research and viewing around tourism

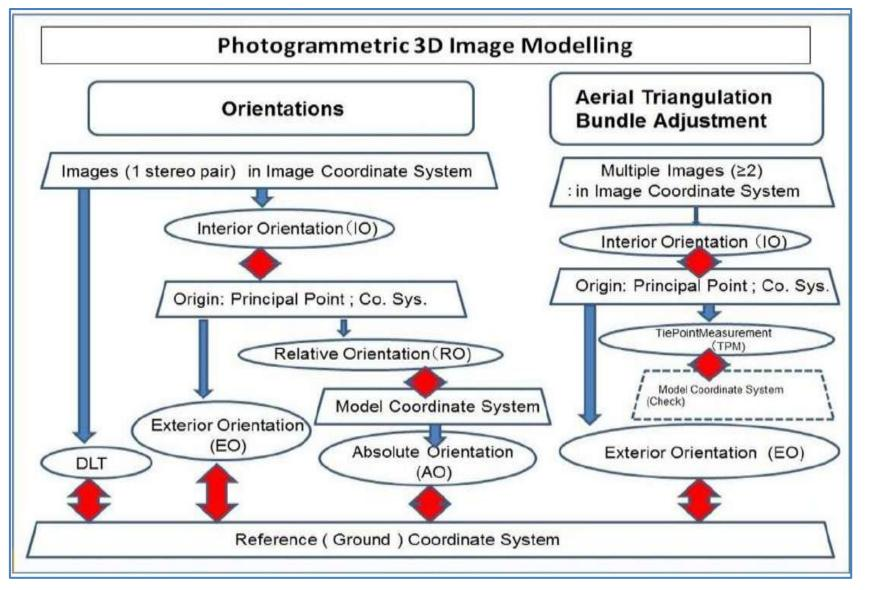
4) Smart phone/ Tablet supported image communication

in real time mode

5) We could expect further more development

with Robotics and Artificial Intelligence.

3.2 Photogrammetric 3D Image Modelling



3.3 Drone/Helicopter Photogrammetry

Planimetric Accuracy : $\delta P = H/f * \epsilon$ (\approx pixel size) Height Accuracy : $\delta P = H/B * H/f * \epsilon$ (\approx pixel size)

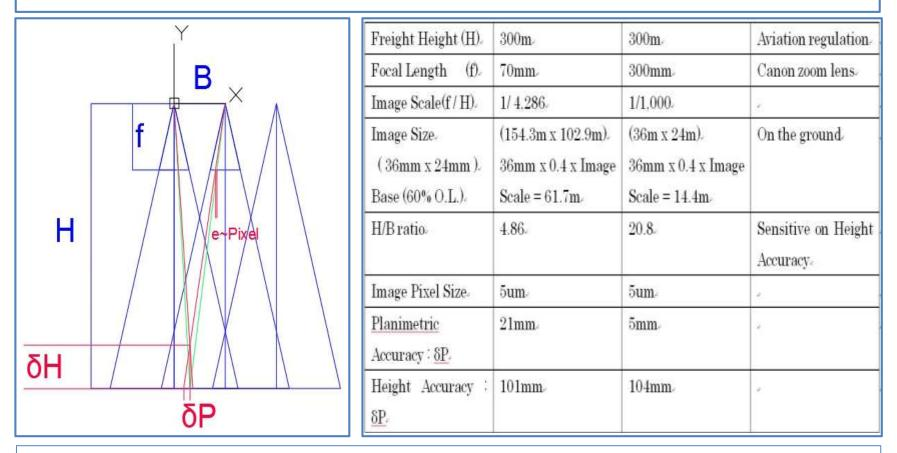


Fig. 5 Accuracy calculation : Flight plan B/H ratio issue

4. Cadastral 3D mapping Standards 4.1 CADASTRE2014 : GeoInfoDok : ALKIS



Cadastral standard : "Cadastre 2014"

Land Administration Domain Model and Social Tenure Domain Model.

Land ownership, land administration and land registration in Germany.

"GeoInfoDok" : ALKIS (German Official Cadastral Information System)

4.2 Cadastral 3D mapping standards; new type

: topographical, land-use, soil science and geological maps

Google-Map and Google-Earth has influenced map production policies.

for topographical, land-use, soil science and geology map productions.

For Cadastral 3D Mapping, we do need new definition of map object, presentation method and representation media for various purposes in administrative organizations and citizenship.

Cadastral Survey / Real Property Registration like AAA in Germany

4.3 Peatland oriented topographic map and Peatland oriented cadastral map

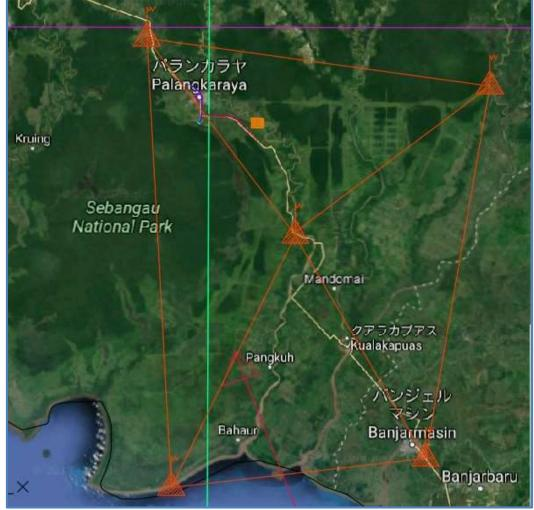
As Kalimantan Peatland area has the largest portion of the area

, so ground control, topographic mapping could be realized in defining peatland features with facility features.

As for land registration process, Peatland oriented cadastral mapping is georeferenced

and timely representation of the area, using the above mentioned major approaches.

=>FKP 5 reference stations



4.4 Mapping (Peatland) features

DJI-PalangkaRaya (2018)

- * Peatland features are derived from generation/transition/ process of each peatland.
- * Mapping expressions reflect peatland features.
- Different aspects of mapping expressions need to have specified.
- Major products;
- : 3D image model
- , Ortho-image
- , DEM height data
- : Analysis data sets.

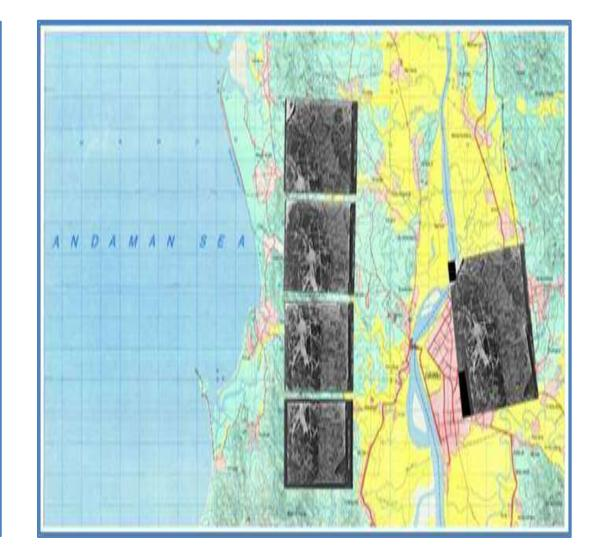


4.5 Mapping = 3D modeling approaches

Applicable approach for 3D modeling; 1. Photogrammetry : drone, helicopter, satellite photogrammetry

Aerial photos(1944) : Ortho images Mosaic

- 2. LIDAR terrain surfacing
- 3. Satellite sensor terrain surfacing and presentation



CADASTRE2014 JAPAN to OSAKA- ALKIS TYPE CADASTRE

References

```
Hasegawa, Hiroyuki (2013)
```

, 3D Image Map Archive Designed Area Studies (3D-IMADAS) Pacific Neighborhood Consortium : Annual Conference and Joint Meetings 2013

Kraus, Karl (2000)

, "Photogrammetrie" Band III; Duemmler

Kummer et.al. (2015)

, "Das deutsche Vermessungs- und Geoinformationswesen 2015"

; Wichmann

Luhmann, Thomas (2018)

, "NahbereichsPhotogrammetrie"; Herbert Wichmann Verlag

CADASTRE2014 JAPAN to OSAKA- ALKIS TYPE CADASTRE

References

```
Niemeier, Wolfgang (2008)
, "Ausgleichungsrechnung"; Walter de Gruyter
```

```
Seeber, Guenter (2003)
, "Satellite Geodesy "; Walter de Gruyter
```

```
Snyder, John P. (1987)
, "Map Projections-A Working Manual "
U.S. Geological Survey Professional Paper 1395
```

FIG Congress 2018; Istanbul, Turkey,

Social Tenure Domain Model and 3D modeling by UAV photogrammetry

Thank you very much for your kind attention !!!

Hiroyuki HASEGAWA, Japan GeoNet, Inc.