

Organized by

Main Supporters



Platinum Sponsors







IMPACT OF PLANNING ON LAND VALUE IN URBAN RENEWAL PRACTICE: THE CASE OF ISTANBUL- FIKIRTEPE

Sezen Tarakçı, Sevkiye Sence Turk

Istanbul Arel University, Istanbul, sezentarakci@arel.edu.tr

Istanbul Technical University, Istanbul, turkss@itu.edu.tr





NECT: ETIES anbul

- The purpose of this paper is both to demonstrate flexibility in the planning system with the latest legislation on urban renewal (Law No. 6306), and to analyze the land value capture in the project-based approach resulting from the flexibility provided.
- Fikirtepe was used as a case study area.
- Fikirtepe, which is one of the first gecekondu areas in Istanbul, was declared a special project area in 2005, and a risky area by Law No. 6306 in 2013.



CONTENT

- 1. Literature Backround
- 2. The Impact of Flexibility On Land Value Capture in Turkey
- 3. The Case of Fikirtepe Urban Renewal Area
- 4. General Evaluation and Conclusion



LITERATURE BACKROUND

- The discussions between planning systems are about the dilemma of flexibility versus certainty.
- In a comparative study, the European Commission found a two-way trend in planning practices:
 - Countries with regulatory planning systems tend to be flexible.
 - Countries with strategic planning systems are seeking greater certainty (European Commission, 1997).

- Land value capture refers to the capture of the value created by efforts of public.
- Public value capture refers to a government capturing part or all the economic value increase of land and real estate. With this goal, governments can use different sorts of instruments (Alterman, 2012; Munoz Gielen, 2016).





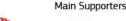
Charecteristics of Urban Renewal in Turkey

- Turkey's planning system is a regulatory plan-led system
- The planning system offers a perspective based on plan-led approaches.
 - However, "Local spatial plans" at the urban scale are inflexible and rigid (Ersoy, 2000; Tasan-Kok, 2006; Özden, 2008; Keleş, 2012, Özkan and Türk, 2016).

Since 2000, significant changes have started in the planning system which is defined as regulatory in theory, towards a flexible planning system in practice (Özkan and Türk, 2016).

Urban renewal practices occurred with project-led approaches.





Organized by

Platinum Sponsors





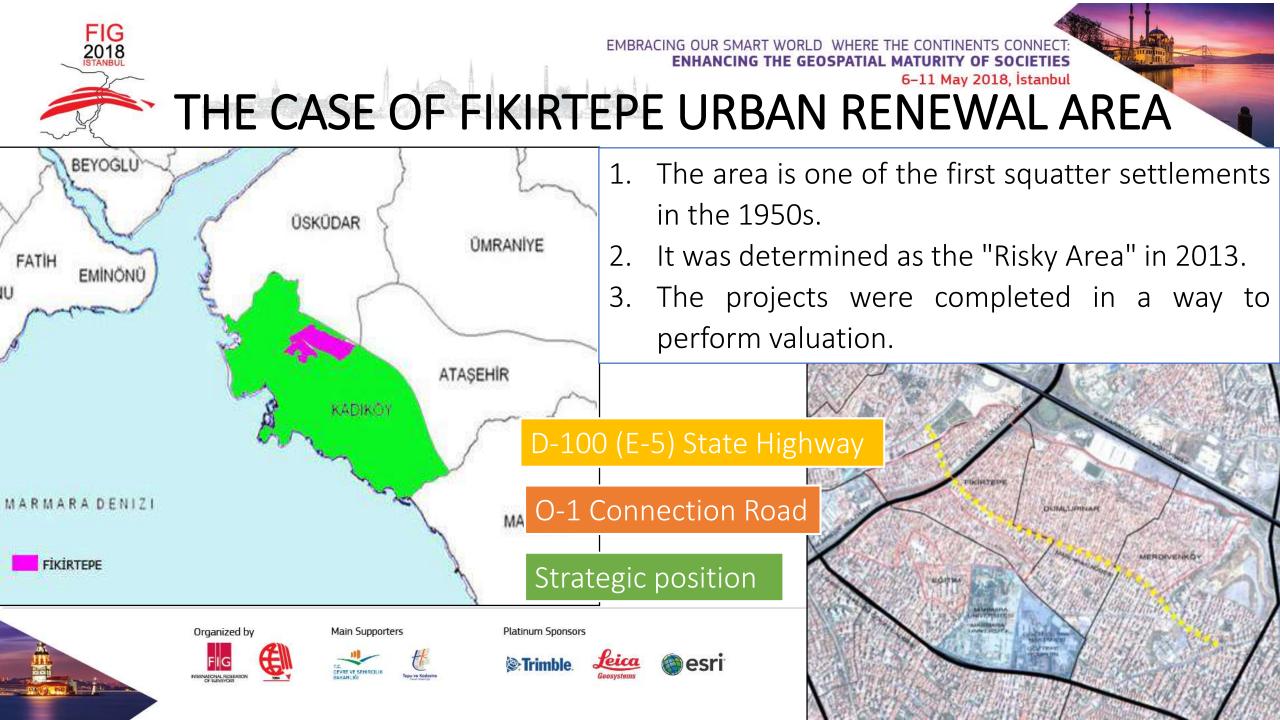
THE IMPACT OF FLEXIBILITY ON LAND VALUE CAPTURE IN TURKEY

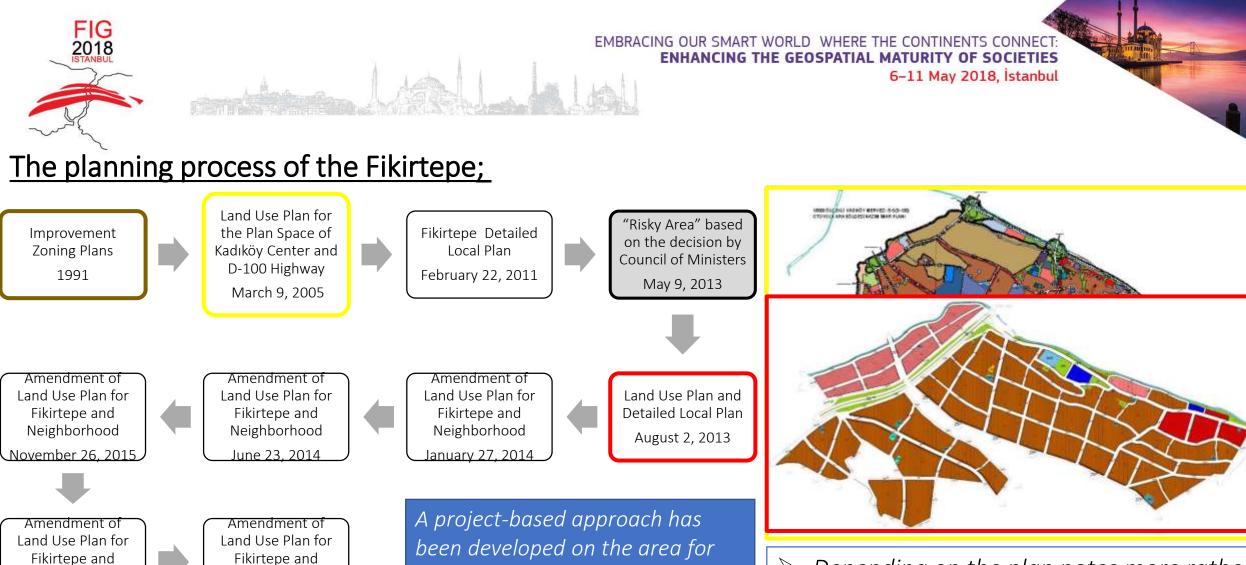
The Approach of Value Capture in Urban Renewal

- The Transformation Law for Areas at Risk of Natural Disaster (Law No. 6306) entered into force as an important and controversial legal tool for urban renewal.
 - The purpose of this law is to identify risky areas for disaster, as well as other urban and rural lands in which risky structures outside these areas are located.
- Urban renewal legislation gives discretionary power to both central governments and local administrations;
 - Determination of the renewal area
 - Completion of the implementation
 - Planning
 - Valuation
 - Expropriation

> As a result of the urban renewal project, the value capture determined by the public are

- Macro instruments like as land acquisition for the public service facilities;
- Direct instruments like as infrastructure participation fee;
- Indirect instruments like as value-added tax.





the last twelve years.

Platinum Sponsors

Trimble

Neighborhood

December 28, 2016

Neighborhood

September 8, 2017

Main Supporters

Organized by

TERNATIONAL FEDER

- Depending on the plan notes more rather than the legal regulations
- Land Use functions and densities are uncertain



ΗH



The Ministry of Environment and Urbanization

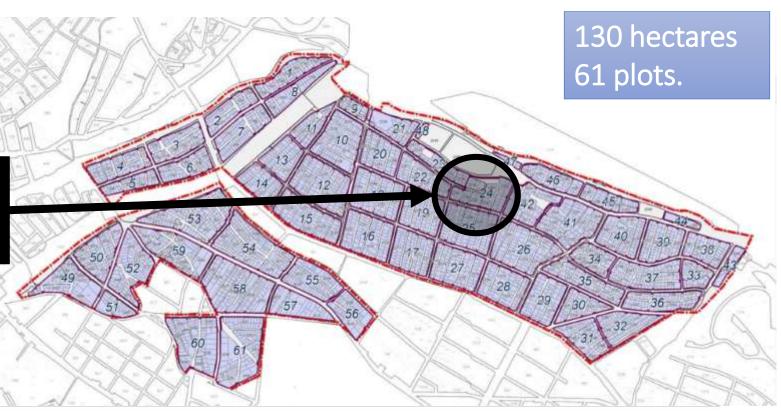
Istanbul Metropolitan Municipality

ACTORS; The Contractor Company (developer)

The land owners

The plot No. 24 selected as the working area. one of the firstly completed projects upon *100% agreement in Fikirtepe district*

Organized by



EMBRACING OUR SMART WORLD WHERE THE CONTINENTS CONNECT

6-11 May 2018, İstanbul



Main Supporters



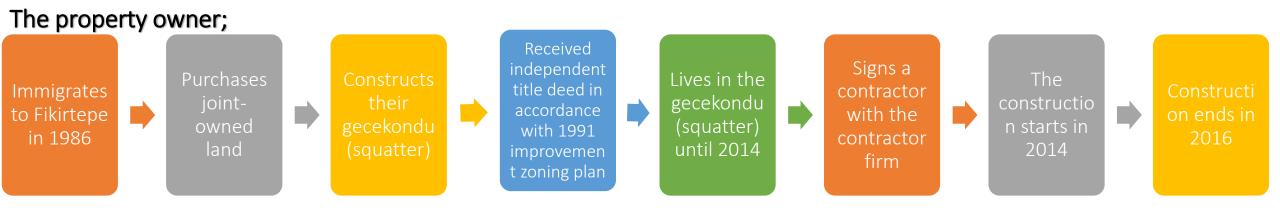
Platinum Sponsors





A scenario was drafted considering the real data in order to perform all calculations.

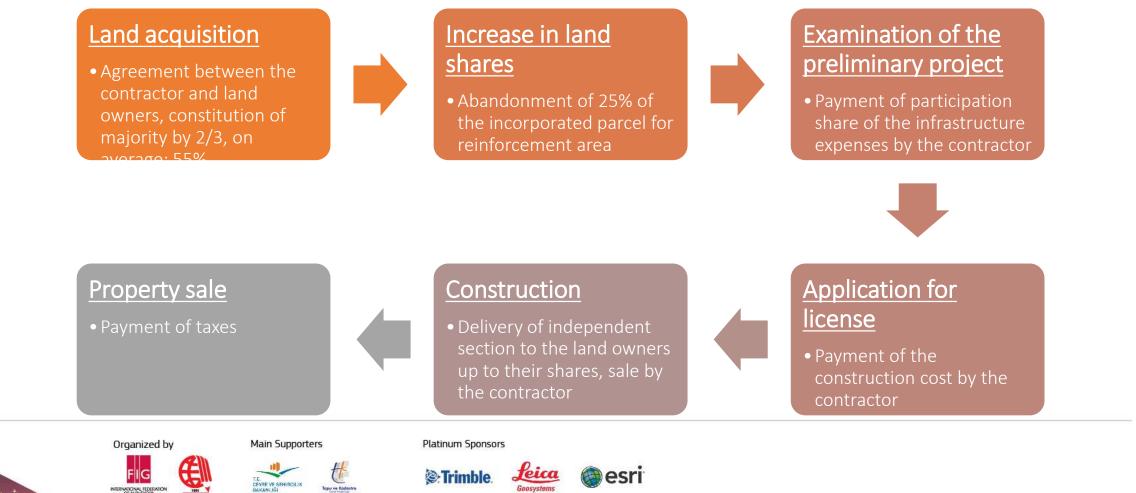
*Also some assumptions were made in order to calculate the value increase.







it is possible to see the phases of the applications performed in Turkey on the following table.



Examination of Value Capture after Urban Renewal

2018

Organized by

Main Supporters

Large-scale projects are conducted within the scope of the Project-Based Scenario.

a. The construction floor space, Building Coverage Ratio (BCR) is taken as 0.50, and calculated based on the net parcel.

WHERE THE CONTINENTS CONNECT

6-11 May 2018, İstanbul

THE GEOSPATIAL MATURITY OF SOCIETIES

- b. The area remaining outside the floor space used by the building constructed on the net parcel was taken as **the landscape area.**
- c. The total number of independent sections were determined as a result of the the project introduction catalogues and examination of the floor plans.
- d. The floor area ratio was calculated as 4.00 since an agreement was made on the selected plot and the parcels formed a plot.
- e. It is accepted that the basement floor at the lowest level of the basement floors constructed for the parking and non-floor area ratio areas were transformed into the trading function.
- f. In the interviews with the contractor company that provided the information that **the areas not included in the floor area ratio occupy the same size of area as the ones included in the floor area ratio.**

Platinum Sponsors

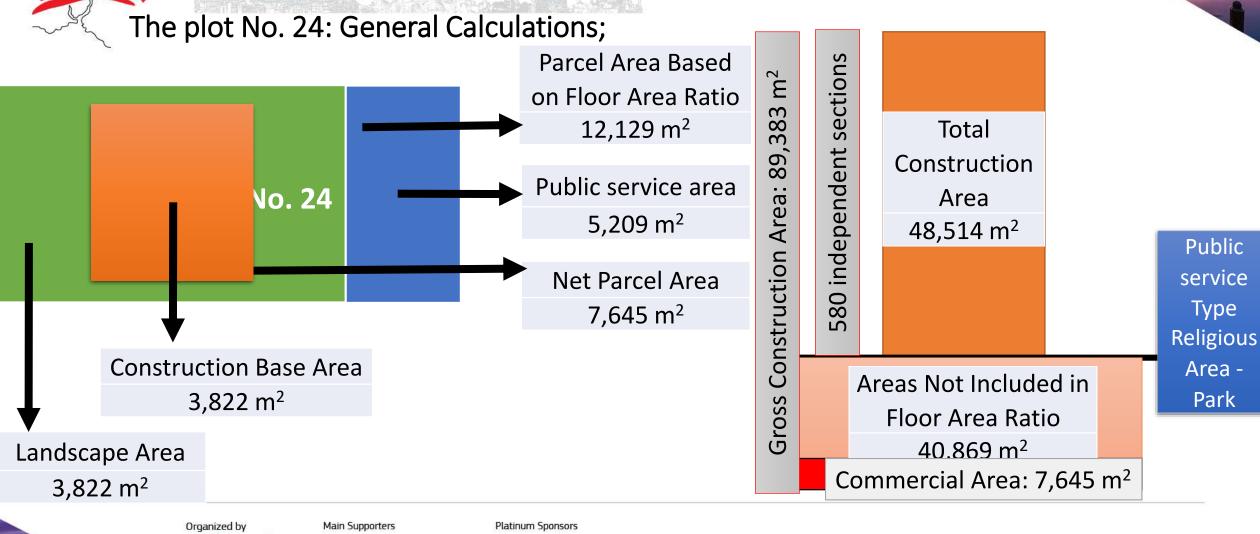




FIG 2018







Land value capture from the planning are transferred to the public as *macro, direct* and *indirect* (Alterman, 2012).

6-11 May 2018, İstanbul

In the working area, the value capture on the area determined by the public;
--

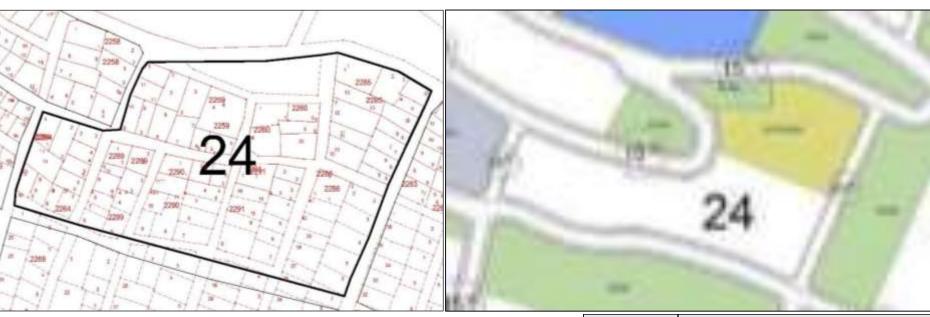
Macro instruments	Direct instruments	Indirect instruments	
Land acquisition for the	Infrastructure	Value-added Tax	
public service facilities	Participation Fee	value-added Tax	





Land acquisition for the public service facilities

- > Project-based scenario starts by assemblying the parcels.
- > The new plot numbered 24 was established by assemblying 85 parcels.



In the areas determined as Residence, Commerce and Commerce-Residence areas, a public service area shall be separated up to 25% of the total net parcel areas.

An area equal to the total of roads, which were closed according to this plan, are separated as an additional public service area.

						Reclai	ming	Public
Organized by	Organized by	Main Supporters	Platinum Sponsor	Plot No	Public service Area Land Value	Autho	rity	
		E.C. CEVER VE SEHIRCILIK BAKANLIGI	Strimble.		4,218,717 Turkish Liras	The	Ministry	, of
				24	(12,412,309-14,846,508 USD)	Financ	e	



Infrastructure Participation Price

> One of the most basic features of the Law No. 6306 is the exemptions related to charges, fees and taxes.

In the planning notes, it is stated that all road and infrastructure prices shall be borne by the property owners or the contractor company.

ENHANCING THE GEOSPATIAL MATURITY

OF SOCIETIES

6-11 May 2018, İstanbul

As a result of the negotiations, it was determined that the participation share of the infrastructure expenses were borne by the contractor company.

The Infrastructure Participation Price was decided to be determined by multiplying the unit cost with the gross parcel area making basis of the floor area ratio.

The infrastructure participation unit cost for the year 2014 is 313,28 m²/TL.

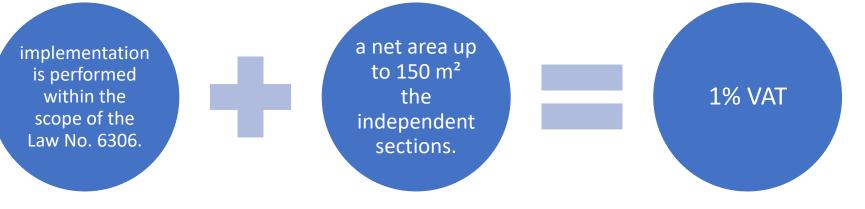
Accordingly, the Infrastructure Participation Price obtained is as follows:

				Plot	Infrastructure	Reclaiming	Public
Organized by			Platinum Sponsors Platinum Spon	No	Participation Price	Authority	
						Istanbul M	etropolitan
				24	3,799,616 TL	Municipality	



Value-added Tax

According to Law No. 3065 on Value Added Tax (VAT), the deliveries and services, which are performed within the framework of commercial, industrial, agricultural activities and self-employment activities, are subject to VAT.



When the projects realized in the working area were examined, it was determined that the average size of the independent section is below 100 m².

ORLD WHERE THE CONTINENTS CONNECT

6-11 May 2018, İstanbul

ENHANCING THE GEOSPATIAL MATURITY OF SOCIETIES

In this respect, this study assumes that the VAT paid in the working area is 1% and this was paid only by the contractor company at delivery to the third parties.

	Organized by Mai	Main Supporters Pla	Plati Plot No	VAT PRICE (1%)	Reclaiming Public Authority
			24	2,161,085 Turkish Liras (6,358,347,605,290 USD)	The Ministry of Finance



In Fikirtepe Urban Renewal Project, the public value capture was realized as obtaining the public service areas free of charge through deduction, infrastructure contribution share and value added tax.

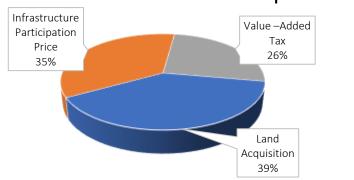
As a result of the research carried out in the working area, it was determined that all the costs were provided by the contractor company.

 Construction Inspection Cost
 Infrastructure Participation Price

 construction cost
 Value Added Tax
 demolition cost
 land deduction of the public service area

The property owner does not have any costs during this process. As a result of completion of the construction, the land owner receives his/her share at the ratio of 55%.





• Land Acquisition • Infrastructure Participation Price • Value – Added Tax



Platinum Sponsors

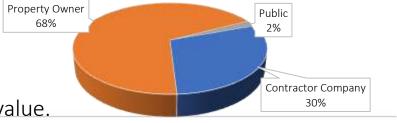
Trimble

GENERAL EVALUATION AND CONCLUSION

- > Large-scale projects are conducted within the scope of the Project-Based Scenario.
- > The results of analysis demonstrate that the urban renewal project is the least winner public (2%).
 - Land value capture for public is few.

Organized by

- Public captured the most value with the macro instruments as land acquisition.
- All of the flexibility gained through both a project-led approach and discretionary power benefits the private sector.
 - On the other hand, all the costs were provided by the developer.
 - So that, value capture of the developer is always the same (30%).
- > The property owner does not have any costs during this process.
 - The land owner receives his/her share, and captured 68% of the total value.



Property Owner

Public

Contractor Company

THE CONTINENTS CONNECT

6-11 May 2018, İstanbul

GEOSPATIAL MATURITY OF SOCIETIES







The research analysis demonstrates that the public have not got benefit from the planning flexibility that has done for value capture in urban renewal projects.

OF SOCIETIES

6-11 May 2018, İstanbul

- The value should not be seen only as financial gain but also destroying of the cities from the flexibility.
- The public can not ensure enough benefit for urban sustainability, while at the same time it damages urban development with the dense population decisions.
- For these results it should be created <u>new methods for ensuring value capture from</u> increasing land value in urban renewal projects in Turkey.





REFERENCES

- Alterman, R. (2012). Land-Use Regulations and Property Values The "Windfalls Capture" Idea Revisited. K. D.-J. Nancy Brooks icinde, The Oxford Handbook of Urban Economics and Planning (s. 755-786). Oxford: Oxford University Press.
- Bektaş, Y. (2014). Bir Kentleşme Stratejisi Olarak Yasanın Kentsel Mekanı Dönüştürmedeki Etkisi: Ankara Örneği (The Impact of Law on Transforming Urban Space as an Urbanization Strategy: The Case of Ankara) Planlama Dergisi (The Planning Journal), 3(24), 157-172 (in Turkish).
- Buitelaar, E., & Sorel, N. (2010). Between the rule of law and the guest for control: Legal
- certainty in the Dutch. Land Use Policy(27), 983-989.
- Ergün, N. (2006). Gentrification Kuramlarının Istanbul'da Uygulanabilirliği. D. Behar, & T. İslam içinde, Istanbul'da Soylulaştırma Eski Kentin Yeni Sahipleri (Gentrification in Istanbul: The New Owners of the Old City in The Applicability of Gentrification Theories to Istanbul, D. Behar & T. İslam) Istanbul: Istanbul Bilgi Üniversitesi Yayınları (in Turkish).
- Ersoy, M. (2000). İmar Planlarının Kademelenmesi ve Farklı Ölçeklerdeki Planlar Arasındaki İlişki. M. Ersoy, & Ç. Keskinok içinde, Mekan Planlama ve Yarqı Denetimi. (Space Planning and Judicial Control in The Staging of Zoning Plans and Relationships between Plans of Different Scales, M. Ersoy & C. Keskinok) Ankara: Yargi Yayinevi (in Turkish).
- Genç, F. (2014). Gecekonduyla Mücadeleden Kentsel Dönüşüme Türkiye'de Kentleşme Politikaları. (Urbanization Policies in Turkey: From the Fight against the Slums to Urban Transformation) Adnan Menderes Üniversitesi Sosyal Bilimler Enstitüsü Dergisi, 1(1), 15-30 (Journal of Adnan Menderes University Social Sciences Institute) (in Turkish).
- Göksin, Z. A. (2009). Sürdürülebilir Mahalle Yenilesmesinde Toplum Tabanlı Model: Kadıköy-Fikirtepe İcin Bir Model Önerisi. İstanbul: Mimar Sinan Güzel Sanatlar Üniversitesi Fen Bilimleri Enstitüsü.
- Gür, S. & Türk, Ş. Ş. (2014). 6306 Sayılı Kanunla Yeniden Ortaya Çıkan Bina Ölçeğinde Kentsel Yenileme Pratiği: Bağcılar İlçesi Örneği (The Practice of Urban Renewal on a Building Level Reemerging with Law No. 6306: The Case of the Bağcılar District) 38. Dünya Şehircilik Günü Kolokyumu. (38th World Urbanism Day Colloquium) Istanbul: TMMOB Şehir Plancıları Odası (in Turkish).
- Güzey, Ö. (2016). The last round in restructuring the city: Urban regeneration becomes a state policy of disaster prevention in Turkey. Cities (50), 40-53.
- Hartzok, A. (2009). Land Value Capture: Case Studies, Policy Implementation and GIS Land Value Mapping. Financing affordable housing and infrastructure in cities: towards innovative land and property taxation (s. 52-53). Varsova: UN-Habitat Warsaw Office.





Organized by

EMBRACING OUR SMART WORLD WHERE THE CONTINENTS CONNECT: ENHANCING THE GEOSPATIAL MATURITY OF SOCIETIES 6-11 May 2018, İstanbul

- Janssen-Jansen, L. (2008). Space for Space, a transferable development rights initiative for changing the Dutch landscape. *Landscape and Urban Planning*, 87, 192-200.
- Keleş, R. (2012). Kentleşme Politikaları (Urbanization Policies) (12 b). Ankara: İmge Kitapevi (in Turkish).
- Köktürk, E. & Köktürk, E. (2007). Türkiye'de Kentsel Dönüşüm ve Almanya Deneyimi (Urban Transformation in Turkey and the Germany Experience) 11. Türkiye Harita Bilimsel ve Teknik Kurultayı. (11th Turkish Scientific and Technical Mapping Symposium) Ankara: TMMOB Harita ve Kadastro Mühendisleri Odası (in Turkish).
- Kuyucu, T. & Ünsal, Ö. (2010). 'Urban Transformation' as State-led Property Transfer: An Analysis of Two Cases of Urban Renewal in Istanbul. Urban Studies, 47(7), 1479–1499.
- Kütük İnce, E. (2006). ., Kentsel Dönüsümde Yeni Politika, Yasa ve Eğilimlerin Degerlendirilmesi "Kuzey Ankara Girişi (Protokol Yolu) Kentsel Dönüsüm Projesi. Ankara: Gazi ÜNiversitesi Fen Bilimleri Enstitüsü.
- Munoz Gielen, D. (2010). Capturing Value Increase in Urban Redevelopment . Leiden : Sidestone Press.
- Munoz Gielen, D. (2016). An International Comparison on Public Value Capture Instruments, And How They Work within Public and Private Urban Land Policies. ICUP2016 - International Conference on Urban Planning, (s. 51-68). Nis, Serbia.
- Munoz Gielen, D., & Tasan-Kok, T. (2010). Flexibility in Planning and the Consequences for Public-value Capturing in UK, Spain and the Netherlands. *European Planning Studies*, 18(7), 1097-1131.
- Özden, P. P. (2008). Üst Ölçekli Planlamadan Projeci Yaklaşıma Planlamanın Değişen Yüzü (The Change in Planning from Super Scale Planning to the Project Approach) (in Turkish).
- Özkan, H. A. (2012). Planlama Sistemlerinde Esneklik Kavramı: Türkiye Üzerine Bir Analiz (The Concept of Flexibility in Planning Systems: An Analysis of Turkey) Istanbul: Istanbul Teknik Üniversitesi (in Turkish).
- Özkan, H. & Türk, Ş. (2016). Emergence, formation and outcomes of flexibility in Turkish planning practice. *IDPR, 38,* 25-54.
- Rivolin, U. J. (2008). Conforming And Performing Planning Systems in Europe: An Unbearable Cohabitation. Planning, Practice & Research, 23(2), 167-186.
- Steele, W. & Running, K. (2012). Flexibility Versus Certainty: Unsettling The Land-Use Planning Shibboleth in Australia. *Planning, Pratice & Research, 27*(2), 155-176.
- Şen, B. & Türkmen, H. (2014). Başıbüyük- Bir Kentsel Dönüşüm Sınaması. A. Türkün içinde, *Mülk, Mahal, İnsan Istanbul'da Kentsel Dönüşüm* (s. 143-188). (*Properties, Spaces, Humans Urban Transformation in Istanbul* in Başıbüyük- A Testing of Urban Transformation. A. Türk) Istanbul: Istanbul Bilgi Üniversitesi Yayınları (in Turkish).





- Tarakçı, S. & Türk, Ş. (2015). Istanbul'da Deprem Riskinin Azaltilmasi Gerekçesine Dayali Kentsel Yenileme Uygulamalari (Urban Renewal Practices in Istanbul Due to Mitigation of the Risk of Earthquake) 8. Ulusal Deprem Mühendisliği Konferansı, 11 Mayıs-14 Mayıs, 2015. (8th National Earthquake Engineering Conference, May 11-14, 2015) Istanbul: TMMOB Harita Mühendisleri Odası (in Turkish).
- Tarakçı, S., & Türk, Ş. Ş. (2017). Flexibility in Urban Renewal Practices: The Case of Turkey. AESOP Annual Congress'17 Lisbon Spaces of Dialogue for Places of Dignity: Fostering the European Dimension of Planning. Lisbon.
- Tasan-Kok, T. (2006). Küresel Bütünleşme Sürecinde Kurumsal ve Mekânsal Değişim: Budapeşte, Istanbul ve Varşova Örnekleri. A. Eraydın içinde, Değişen Mekan Mekânsal Süreçlere İlişkin Tartışma ve Araştırma Toplu Bakış: 1923-2003 (s. 307-339). (A Comprehensive Review of Changing Spaces, Discussion on Spatial Processes and Research in Institutional and Spatial Change in the Process of Global Integration: The Cases of Budapest, Warsaw, and Istanbul, A. Eraydın) Ankara: Dost Kitapevi Yayınları (in Turkish).
- Tasan-Kok, T. (2008). Changing Interpretations of 'Flexibility' in the Planning Literature: From Opportunism to Creativity? International Planning Studies, 13(3), 183-195.Tekeli, İ. (2012). Türkiye Kent Planlamasının Yeniden Kurumsallaşmasını Düzenlerken Düşünülmesi Gerekenler Üzerine (On What to Consider as the Reinstitutionalization of Turkey's Urban Planning is Being Organized) Journal of the Chamber of City Planners (3-4), 53-65 (in Turkish).
- Tekeli, İ. (2009). Kentsel Arsa, Altyapı ve Kentsel Hizmetler. İstanbul: Tarih Vakfı Yurt Yayınları.
- Tekeli, İ. (2012). Türkiye Kent Planlamasının Yeniden Kurumsallaşmasını Düzenlerken Düşünülmesi Gerekenler Üzerine, *Journal Of The Chamber Of City Planners*(3-4), 53-65.
- Timlin, R. (2011). An Economic Analysis of Town Planning Institutions. Lund: Lund University.
- Ünlü, T. (2006). Kentsel Mekânda Değişimin Yönetilmesi (Managing Change in the Urban Space) METU Journal of the Faculty of Architecture, 23(2), 63-92 (in Turkish).
- Üstün, G. (2014). Kentsel Dönüşüm Hukuku (Urban Transformation Law) Istanbul: On İki Levha Yayıncılık (in Turkish).





Thank you for listening....

