



ORGANISED BY



















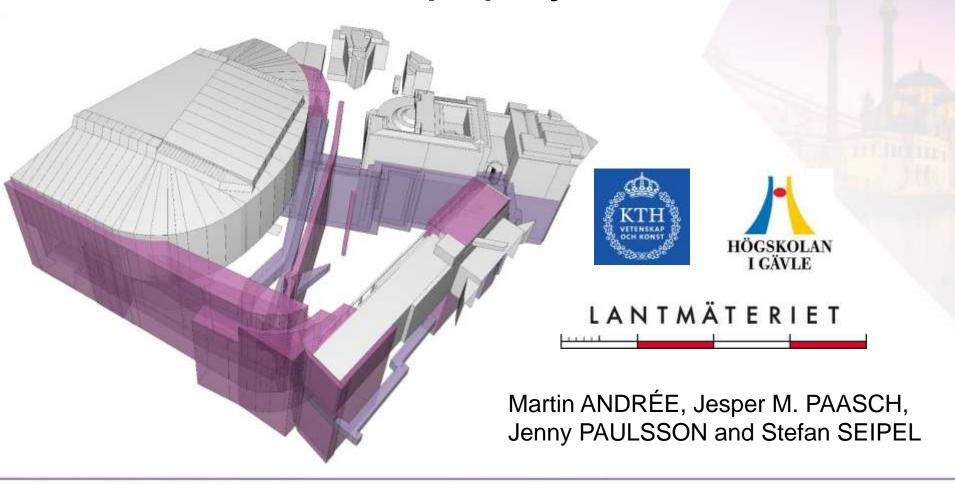


6-11 May 2018 ISTANBUL

EMBRACING OUR SMART WORLD WHERE THE CONTINENTS CONNECT:

ENHANCING THE GEOSPATIAL MATURITY OF SOCIETIES

BIM and 3D property visualisation





ORGANISED BY















6-11 May 2018 ISTANBUL

EMBRACING OUR SMART WORLD WHERE THE CONTINENTS CONNECT:

ENHANCING THE GEOSPATIAL MATURITY OF SOCIETIES




- Annual investments > 300 billion kr (ca 30 billion Euro)
- Over 500.000 employed
- Over 20.000 companies, many SME, 290 municipalities
- From planning to turnkey> 8 år
- Housing and services 40 % of Sweden's total energy use

• 40 %

Reduced environmental impact in new builds and renovations

- 33 %
 Reduced time from plan to finished product
- 33 %
 Reduced building cost
- Modern business logic including new value chains





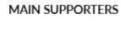






Sector:















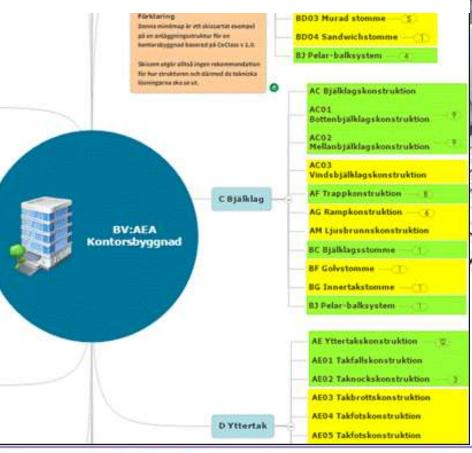




6-11 May 2018 ISTANBUL

EMBRACING OUR SMART WORLD WHERE THE CONTINENTS CONNECT:

The common language of the industry **IFC and CoClass**















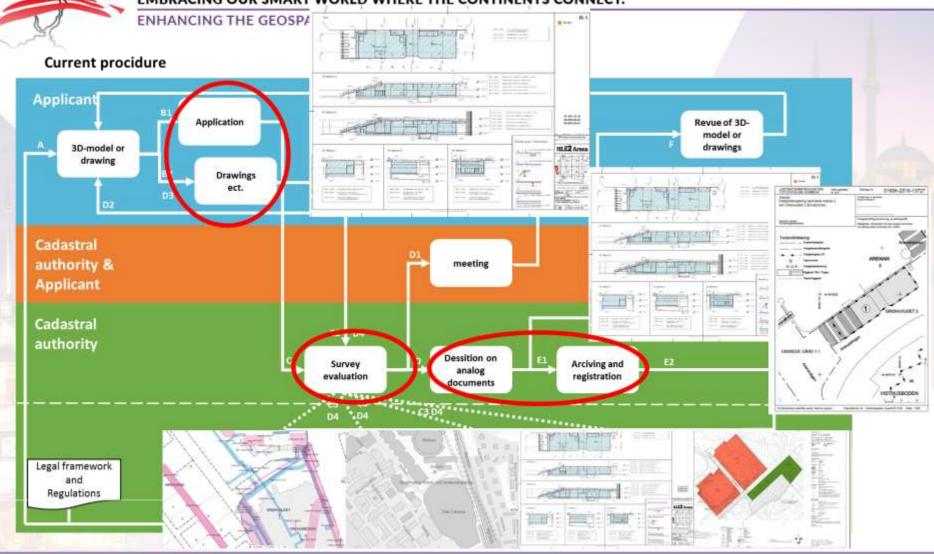


THE SCIENCE OF WHERE





XVI FIG Congress 2018 6-11 May 2018 ISTANBUL EMBRACING OUR SMART WORLD WHERE THE CONTINENTS CONNECT: ENHANCING THE GEOSPA





ORGANISED BY















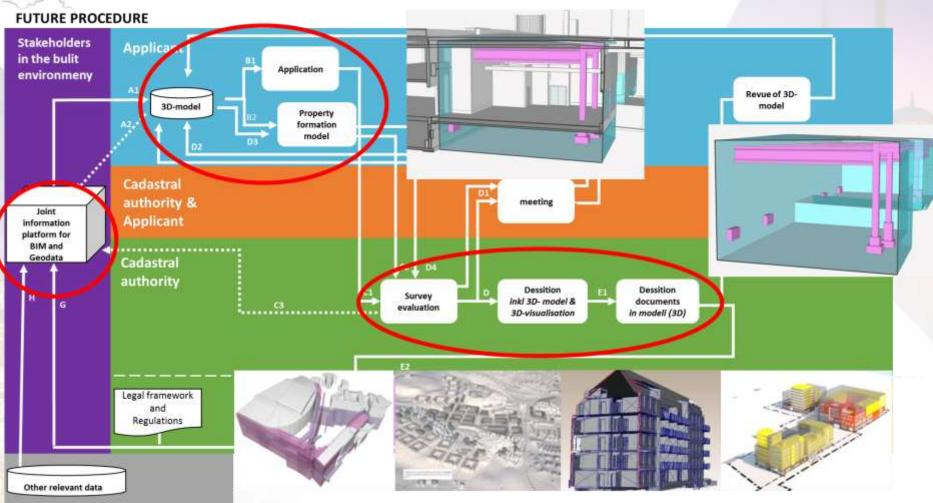




6-11 May 2018 ISTANBUL

EMBRACING OUR SMART WORLD WHERE THE CONTINENTS CONNECT:

ENHANCING THE GEOSPATIAL MATURITY OF SOCIETIES

















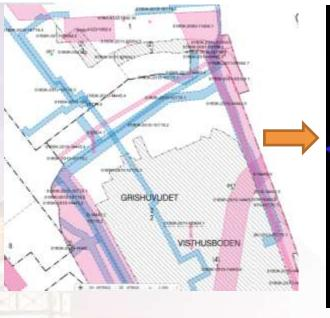


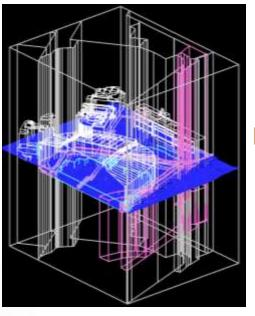
6-11 May 2018 ISTANBUL

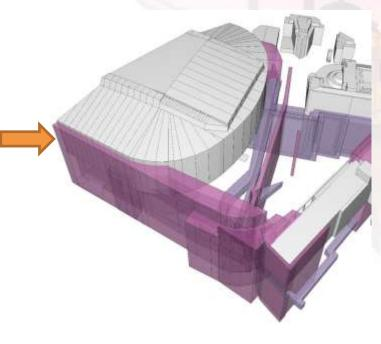
EMBRACING OUR SMART WORLD WHERE THE CONTINENTS CONNECT:

ENHANCING THE GEOSPATIAL MATURITY OF SOCIETIES

The cadastreal index map From 2D to 3D





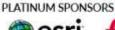












THE SCIENCE OF WHERE



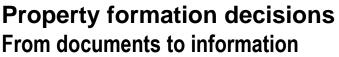





6-11 May 2018 ISTANBUL

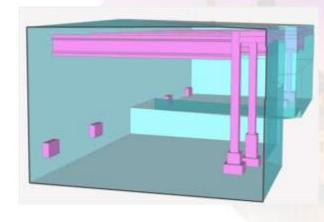
EMBRACING OUR SMART WORLD WHERE THE CONTINENTS CONNECT:

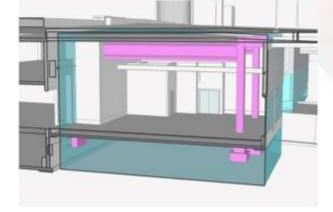
ENHANCING THE GEOSPATIAL MATURITY OF SOCIETIES





















THE SCIENCE OF WHERE



