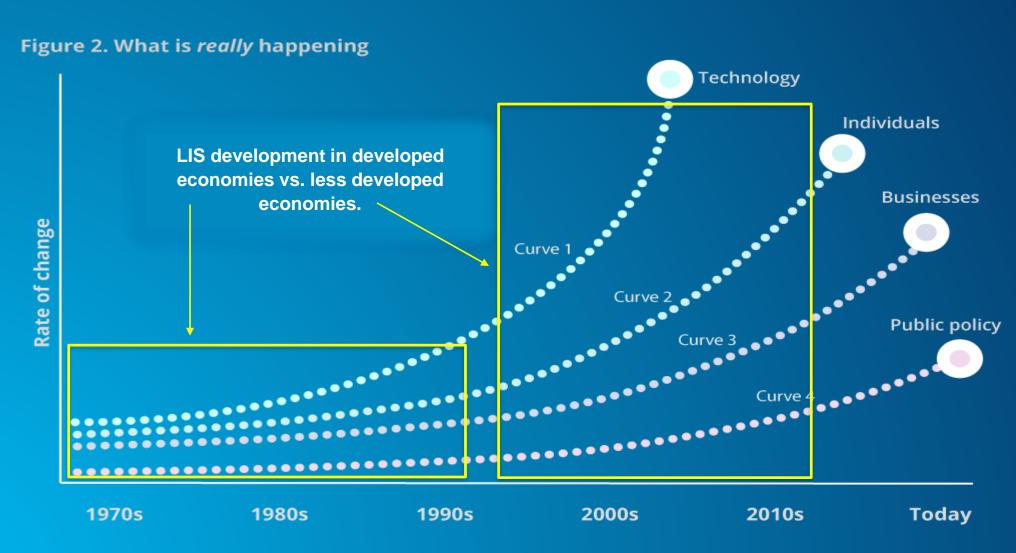


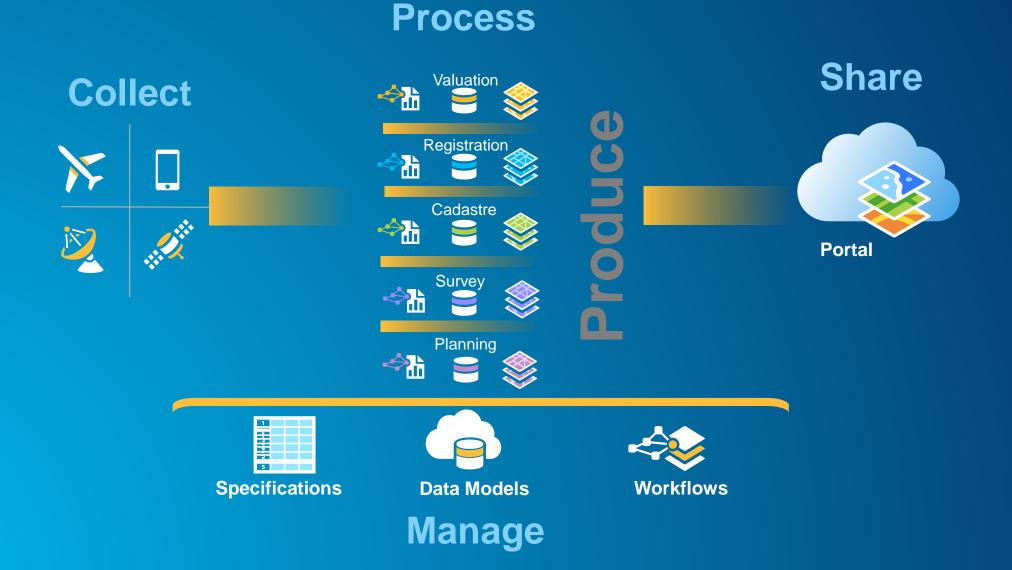
Technological Change and Ability to Adapt



What is Fit-for-Purpose Land Administration?

- Flexible in the spatial data capture approaches to provide for varying use and occupation.
- Inclusive in scope to cover all tenure and all land.
- Participatory in approach to data capture and use to ensure community support.
- Affordable for the government to establish and operate, and for society to use.
- Reliable in terms of information that is authoritative and up-to-date.
- Attainable in relation to establishing the system within a short timeframe and within available resources.
- Upgradeable with regard to incremental upgrading and improvement over time in response to social and legal needs and emerging economic opportunities.

Land Administration Functions



Land Administration Community's Response

Functional Requirements

Less More

 Open-source mobile data collection tools Commercial Off-the-Shelf (COTS) Solution Highly Customized
 Systems with Unique
 Requirements

Drawbacks:

- Limited functionality
- No scalability
- No data editing and management capabilities
- Requires customization for each locale

Drawbacks:

- Unique requirements may be missing
- System not owned by customer
- Dependent on vendor and licensing costs

Drawbacks:

- Longer to develop & deploy
- Increased business risk
- Higher total cost of ownership
- Static System; not easily upgradeable
- Difficult to maintain

Fit-for-Purpose: Comparing COTS vs. Custom

Fit-for-Purpose Attributes		COTS		Custom
Reliable	+	Tested internally and by thousands of customers every day	_	Thorough testing requires huge investment of time and capital
Flexible in Terms of Spatial Data Capture Approaches	+	Yes	+	Yes
Inclusive of All Tenure Types	+	Yes	+	Yes
Participatory in Approach to Data Capture & Community Support	+	Yes	+	Yes
Affordable to Establish & Operate (Total Cost of Ownership)	+	Usually less expensive to acquire and maintain	_	Usually more expensive to create, test, debug, secure and maintain
Quick to Deploy	+	Shorter time to deliver	_	Longer time to deliver
Upgradeable	+	Evolving system with COTS releases and updates	-	Requires coding and services to upgrade/migrate

Upgradeable, Scalable & Modular

3. Full Enterprise Production

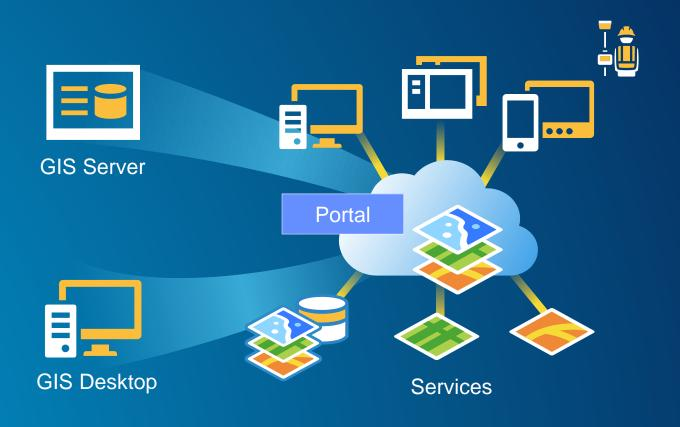
- ArcGIS Enterprise & Portal
- Parcel editing solution
- AGOL and ready to use content
- COTS Apps

2. Simple Desktop, Small Department

- Parcel editing solution
- AGOL and ready to use content
- COTS Apps

1. Getting Online – Fit-for-Purpose

- AGOL and ready to use content
- COTS Apps



What is Web GIS?

Foundation of a modern GIS


- A pattern, or architectural approach
- Based upon services
- Supports Identity
- Cloud, on premises, or both
- Uses a Portal



A Portal is an essential component

Of a modern GIS

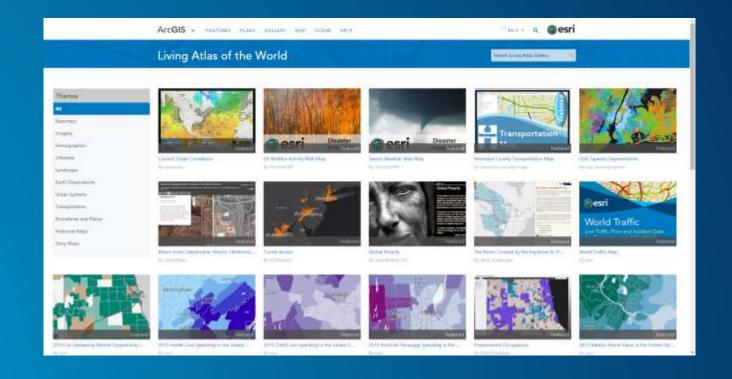
- Framework for managing content
 - Discover, share, and use content
- Manages users
 - Identity, roles, collaboration
- Supports a sharing model
 - Users, groups, privileges
- Supports a geoinformation model
 - Web maps, layers, scenes
- Hosted in the Cloud (ArcGIS Online)
- Hosted on-premises (Portal for ArcGIS)



GIS Content

Living Atlas

- Basemaps
- Demographics and Lifestyle
- Transportation
- Urban Systems
- Earth Observations
- Imagery
- Landscape
- More...

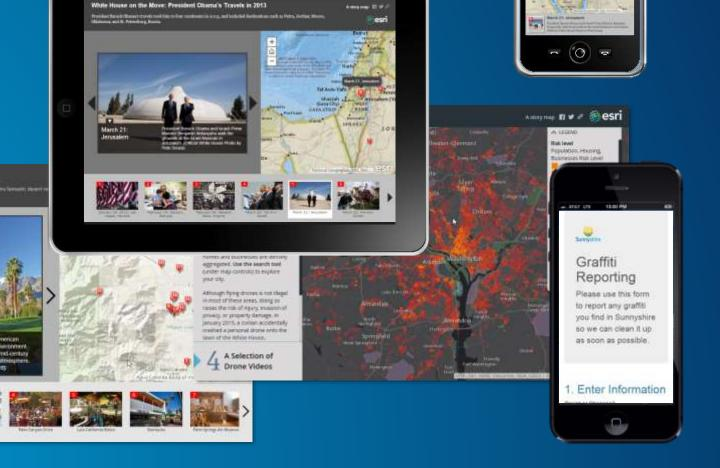


GIS Apps

Configurable, Hosted, no programming required

Palm Springs Map Tour

- Configurable app gallery
- Web AppBuilder
- AppStudio



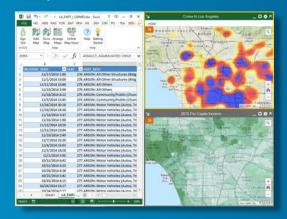
GIS Apps

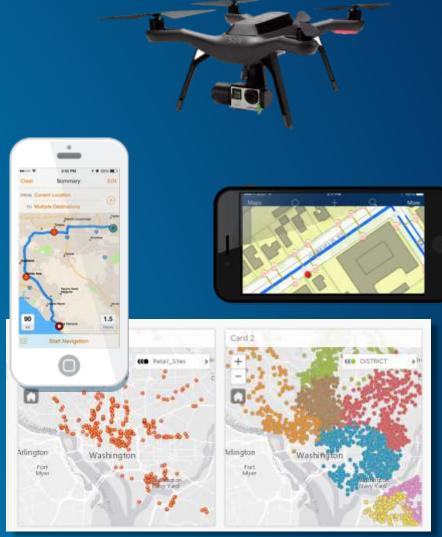
Support your workforce and workflows

- Maps for Office
- Collector
- Operations Dashboard
- Open Data
- Navigator
- Workforce Manager
- Drone2Map
- Insights
- Earth



Maps for Office





ArcGIS Online

Cloud-based Web GIS

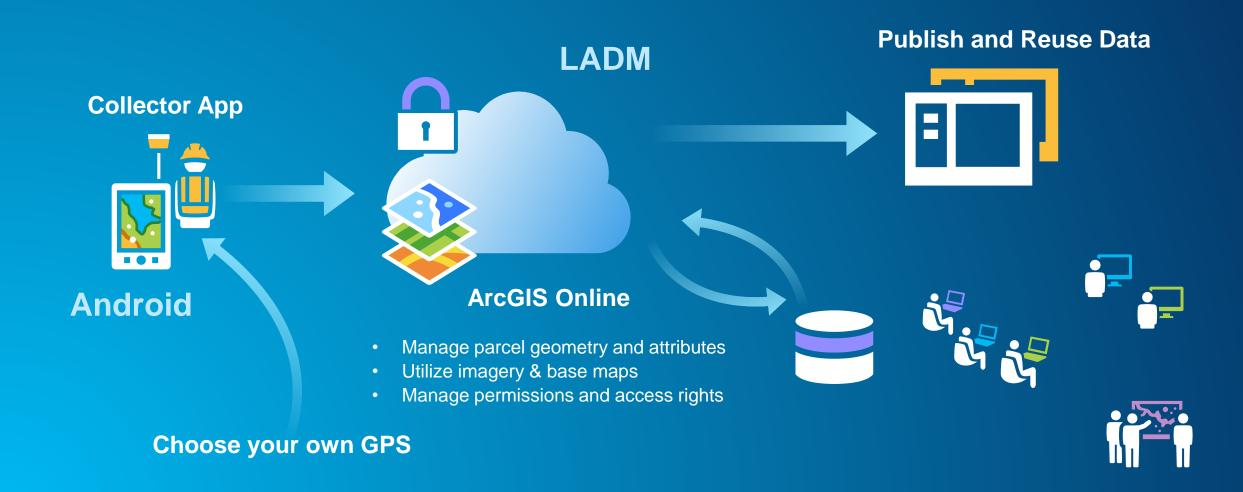
- Administration and security
- Hosted maps, publishing and analytics
- Hosted apps
- Hosted content (Living Atlas)
- Sharing and collaboration
- Integration with on-premises Web GIS



Apps

ArcGIS Delivers Fit-for-Purpose Land Administration

COTS and configurable



Why this Approach?

Fit-for-purpose and fit-for-the-future in a couple of weeks.....

- Fast-to-Implement
- Scalable
- Low Cost
- Reliable
- No Software Development
- Secure

- Leverages External Data
- Accurate
- Future Proof
- Standards-based
- Repeatable
- Works Disconnected

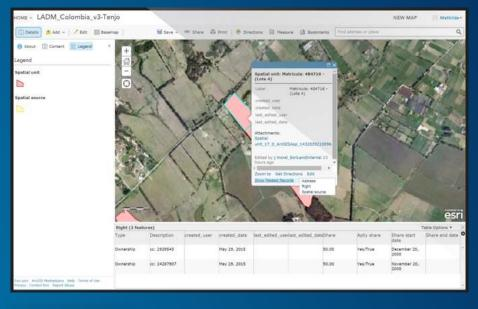
Colombia – Fit-for-Purpose

- Data model LADM / STDM
- Trimble R1 GNSS (sub-meter)
- Orthophotos basemap (digital)
- Collector for ArcGIS on Android
- Cloud Data Storage (spatial and legal)
- Collect Once participatory aspect









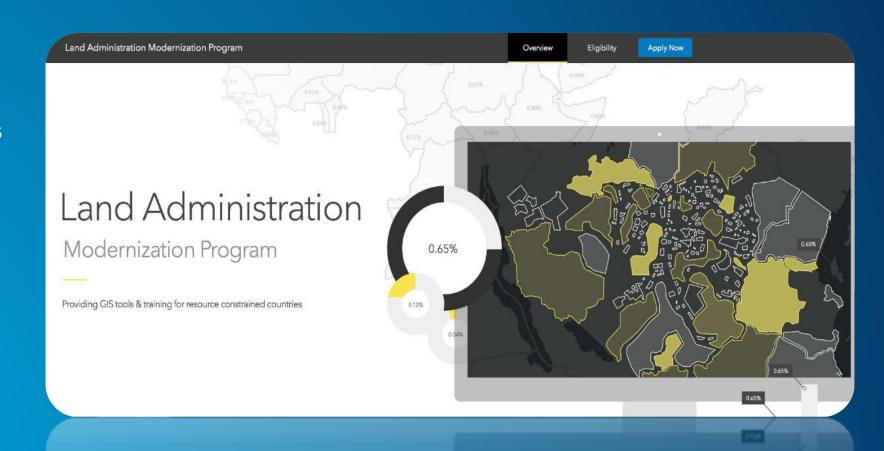




Land Administration Modernization Program

Esri Land Administration Modernization Program

- 72 countries eligible
- Legally mandated cadastral organizations
- Full Esri platform
- 4 year program
- Perpetual licenses
- Small annual administrative fee (\$10k per year)



Questions?

tfella@esri.com