





















TERRESTRIAL 3D LASER SCANNING ON LIVINGSTON ISLAND, ANTARCTICA

Assist. Prof. Asparuh Kamburov

University of Mining and Geology "St. Ivan Rilski" - Bulgaria Department of Mine Surveying and Geodesy





M.Sc. Adil E. Arslan

Istanbul Technical University - Turkey Department of Geomatics Engineering





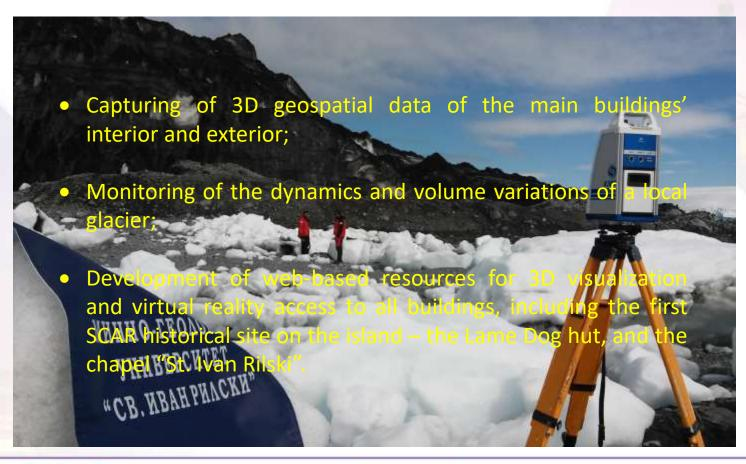


6-11 May 2018 ISTANBUL

EMBRACING OUR SMART WORLD WHERE THE CONTINENTS CONNECT:

ENHANCING THE GEOSPATIAL MATURITY OF SOCIETIES

Main Objectives

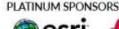


















6-11 May 2018 ISTANBUL

EMBRACING OUR SMART WORLD WHERE THE CONTINENTS CONNECT:

ENHANCING THE GEOSPATIAL MATURITY OF SOCIETIES

ИЯ



First APECS Balkan Meeting, (October 2016, Bulgaria)



ORGANISED BY











THE SCIENCE OF WHERE







6-11 May 2018 ISTANBUL

EMBRACING OUR SMART WORLD WHERE THE CONTINENTS CONNECT:

ENHANCING THE GEOSPATIAL MATURITY OF SOCIETIES

(I) www.polarresearch.center/en/



HOME

ABOUT US

NEWS

PROJECTS - PUBS.

POLREC IN MEDIA

GALLERY

CONTACT US

.

Ross Sea Marine Protected Area World's biggest marine reserve created in Antarctica as Russia drops objections By police / Occober 2a, 2016 The creation of a new international marine reserve in the Ross Sea was made possible after Russia drupped objections

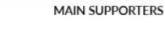
News

- Turkey Hostii COMNAP/SEAR Photo Exhibition
- Graphic: Global warming from 1880 to 2015
- World's blagest marine reserve created in Antarctica as Russia drops objections
- Scientists develop interactive game on impact of climate change on the Aritatolic Ice Sheet

A Tairrie on Antohistic





















6-11 May 2018 ISTANBUL

EMBRACING OUR SMART WORLD WHERE THE CONTINENTS CONNECT:

THE GEOSPATIAL MATURITY OF SOCIETIES





- Laser 3D scanner Stonex X300
- Two dual-frequency GNSS receivers – Trimble R4-2 и Stonex S8+
- Tripod, rod, accessories
- Point cloud in situ data processing software:
- Stonex 3D Reconstructor; Trimble
 Business Center

- Total Station Zeiss Elta 50RS
- Rod with prism

 Post processing point cloud software - Leica Cyclone (May-September 2017)















6-11 May 2018 ISTANBUL

FMRRACING OUR SMART WORLD WHERE THE CONTINENTS CONNECT.





















6-11 May 2018 ISTANBUL

EMBRACING OUR SMART WORLD WHERE THE CONTINENTS CONNECT:

THE GEOSPATIAL MATURITY OF SOCIETIES





ACTIVITIES (LIDAR)

- •82 scans (over 82 hours scan-time);
- •Resolution 1.350' Hz и V (accuracy at 10 m range ~ 4 mm, at 100 m ~ 40 mm);
- Sequential cloud-to-cloud registration, georeferencing,
 3D mesh, and sections through a 30-day demo version of the JRC (Stonex)
 3D Reconstructor software.















6-11 May 2018 ISTANBUL

EMBRACING OUR SMART WORLD WHERE THE CONTINENTS CONNECT:

ENHANCING THE GEOSPATIAL MATURITY OF SOCIETIES





















6-11 May 2018 ISTANBUL

EMBRACING OUR SMART WORLD WHERE THE CONTINENTS CONNECT:

ENHANCING THE GEOSPATIAL MATURITY OF SOCIETIES





















6-11 May 2018 ISTANBUL

EMBRACING OUR SMART WORLD WHERE THE CONTINENTS CONNECT:

ENHANCING THE GEOSPATIAL MATURITY OF SOCIETIES





















6-11 May 2018 ISTANBUL

EMBRACING OUR SMART WORLD WHERE THE CONTINENTS CONNECT:

ENHANCING THE GEOSPATIAL MATURITY OF SOCIETIES

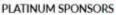




















6-11 May 2018 ISTANBUL

EMBRACING OUR SMART WORLD WHERE THE CONTINENTS CONNECT:

ENHANCING THE GEOSPATIAL MATURITY OF SOCIETIES





















6-11 May 2018 ISTANBUL

EMBRACING OUR SMART WORLD WHERE THE CONTINENTS CONNECT:

ENHANCING THE GEOSPATIAL MATURITY OF SOCIETIES





















6-11 May 2018 ISTANBUL

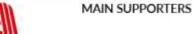
EMBRACING OUR SMART WORLD WHERE THE CONTINENTS CONNECT:

ENHANCING THE GEOSPATIAL MATURITY OF SOCIETIES























6-11 May 2018 ISTANBUL

EMBRACING OUR SMART WORLD WHERE THE CONTINENTS CONNECT:

ENHANCING THE GEOSPATIAL MATURITY OF SOCIETIES





















6-11 May 2018 ISTANBUL

EMBRACING OUR SMART WORLD WHERE THE CONTINENTS CONNECT:

ENHANCING THE GEOSPA























6-11 May 2018 ISTANBUL

EMBRACING OUR SMART WORLD WHERE THE CONTINENTS CONNECT:

ENHANCING THE GEOSPA























6-11 May 2018 ISTANBUL

EMBRACING OUR SMART WORLD WHERE THE CONTINENTS CONNECT:

ENHANCING THE GEOSPATIAL MATURITY OF SOCIETIES

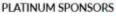




















6-11 May 2018 ISTANBUL

EMBRACING OUR SMART WORLD WHERE THE CONTINENTS CONNECT:

ENHANCING THE GEOSPATIAL MATURITY OF SOCIETIES





















6-11 May 2018 ISTANBUL

EMBRACING OUR SMART WORLD WHERE THE CONTINENTS CONNECT:

ENHANCING THE GEOSPATIAL MATURITY OF SOCIETIES






















6-11 May 2018 ISTANBUL

EMBRACING OUR SMART WORLD WHERE THE CONTINENTS CONNECT:

ENHANCING THE GEOSPATIAL MATURITY OF SOCIETIES

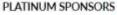




















6-11 May 2018 ISTANBUL

EMBRACING OUR SMART WORLD WHERE THE CONTINENTS CONNECT:

ENHANCING THE GEOSPATIAL MATURITY OF SOCIETIES





















6-11 May 2018 ISTANBUL

EMBRACING OUR SMART WORLD WHERE THE CONTINENTS CONNECT:

ENHANCING THE GEOSPATIAL MATURITY OF SOCIETIES





















6-11 May 2018 ISTANBUL

EMBRACING OUR SMART WORLD WHERE THE CONTINENTS CONNECT:

THE GEOSPATIAL MATURITY OF SOCIETIES





ACTIVITIES (GNSS)

- 23-day period (21 Jan 2017 13 Feb 2017);
- Dual Frequency GPS / GLONASS measurements via Trimble R4-2 Receiver;
- Converting to RINEX format 2.11
- Data Exchange of the Spanish GNSS Research Group (University of Cadiz), maintaining a seasonal GNSS station on Livingston Island.
- Send data to the SCAR database (GIANT-REGAIN)















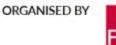
6-11 May 2018 ISTANBUL

EMBRACING OUR SMART WORLD WHERE THE CONTINENTS CONNECT:

ENHANCING THE GEOSPATIAL MATURITY OF SOCIETIES

2017 Expedition











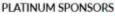












FIG Congress 2018

6-11 May 2018 ISTANBUL

EMBRACING OUR SMART WORLD WHERE THE CONTINENTS CONNECT:







ORGANISED BY

Registration is out of date:

















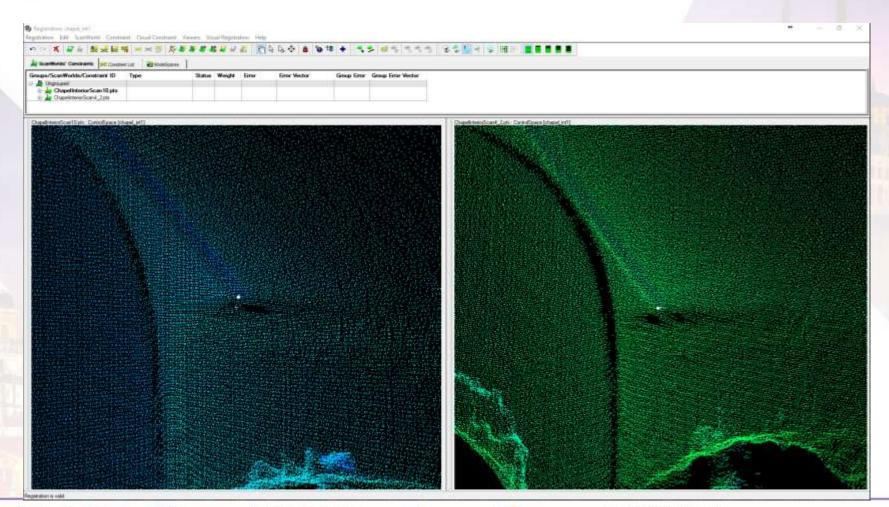




6-11 May 2018 ISTANBUL

EMBRACING OUR SMART WORLD WHERE THE CONTINENTS CONNECT:

ENHANCING THE GEOSPATIAL MATURITY OF SOCIETIES



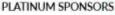


















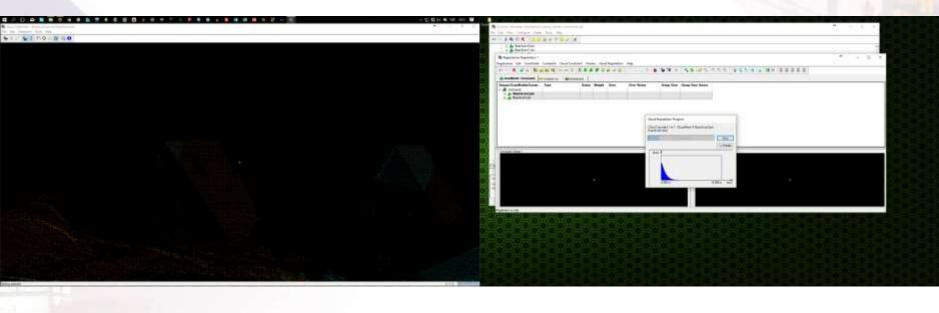


6-11 May 2018 ISTANBUL

EMBRACING OUR SMART WORLD WHERE THE CONTINENTS CONNECT:

ENHANCING THE GEOSPATIAL MATURITY OF SOCIETIES

CO-REGISTRATION





















6-11 May 2018 ISTANBUL

EMBRACING OUR SMART WORLD WHERE THE CONTINENTS CONNECT:

ENHANCING THE GEOSPATIAL MATURITY OF SOCIETIES

Co-registration

Optimize Cloud Alignment Results


Constraint	Scarworld	Scanworld	Function Value (sq m)	RMS (m)	Avg (m)	Min (m)	Max (m)	Point Count	Status
Cloud/Mesh 1	BaseScan2.pts	BaseScan3.pts	0.00015326	0.014	0.011	0.000	0.050	302622	Aligned

















3 FIC

XXVI FIG Congress 2018

6-11 May 2018 ISTANBUL

EMBRACING OUR SMART WORLD WHERE THE CONTINENTS CONNECT:

GEOSPATIAL MATURITY OF SOCIETIES

Geo- Registration SURVEYS



















3 7



XXVI FIG Congress 2018

6-11 May 2018 ISTANBUL



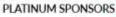





















6-11 May 2018 ISTANBUL

EMBRACING OUR SMART WORLD WHERE THE CONTINENTS CONNECT:

ENHANCING THE GEOSPATIAL MATURITY OF SOCIETIES





















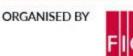
6-11 May 2018 ISTANBUL

EMBRACING OUR SMART WORLD WHERE THE CONTINENTS CONNECT:

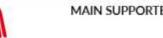
ENHANCING THE GEOSPATIAL MATURITY OF SOCIETIES

2017 Expedition



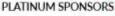




















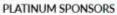
6-11 May 2018 ISTANBUL EMBRACING OUR SMART WORLD WHERE THE CONTINENTS CONNECT.









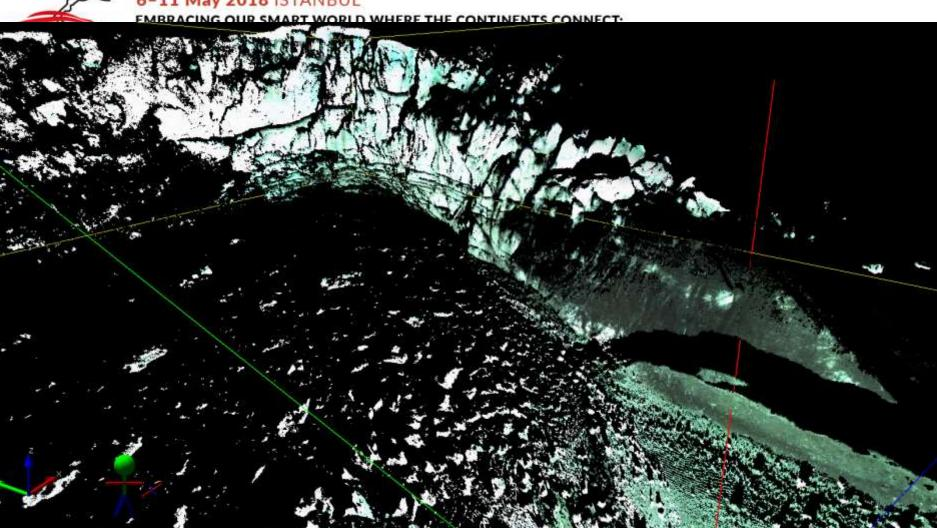








6-11 May 2018 ISTANBUL


















XXVI FIG Congress 2018

6-11 May 2018 ISTANBUL

EMBRACING OUR SMART WORLD WHERE THE CONTINENTS CONNECT:




















6-11 May 2018 ISTANBUL

EMBRACING OUR SMART WORLD WHERE THE CONTINENTS CONNECT.

ENHANCII



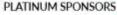






RAKANLIĞI











6-11 May 2018 ISTANBUL EMBRACING OUR SMART WORLD WHERE THE CONTINENTS CONNECT:



















4 FIG 5 2018

XXVI FIG Congress 2018

6-11 May 2018 ISTANBUL
























6-11 May 2018 ISTANBUL

EMBRACING OUR SMART WORLD WHERE THE CONTINENTS CONNECT:

2017 Expedition of societies













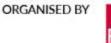




6-11 May 2018 ISTANBUL

EMBRACING OUR SMART WORLD WHERE THE CONTINENTS CONNECT.






















6-11 May 2018 ISTANBUL

EMBRACING OUR SMART WORLD WHERE THE CONTINENTS CONNECT:














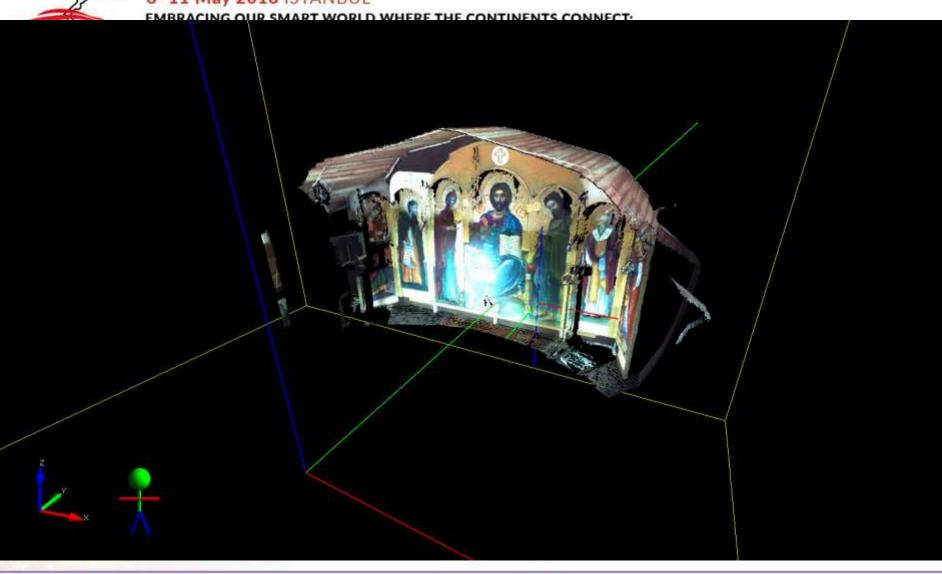






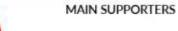
XXVI FIG Congress 2018

6-11 May 2018 ISTANBUL























XXVI FIG Congress 2018

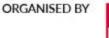
6-11 May 2018 ISTANBUL

EMBRACING OUR SMART WORLD WHERE THE CONTINENTS CONNECT.

ENHANCING



Jesus Icona mesh model













THE SCIENCE OF WHERE





6-11 May 2018 ISTANBUL

EMBRACING OUR SMART WORLD WHERE THE CONTINENTS CONNECT.



Chapel Exterior Mesh model

















XXVI FIG Congress 2018

6-11 May 2018 ISTANBUL

EMBRACING OUR SMART WORLD WHERE THE CONTINENTS CONNECT:



Chapel mesh model detail


















6-11 May 2018 ISTANBUL

EMBRACING OUR SMART WORLD WHERE THE CONTINENTS CONNECT:

2017 Expedition MATURITY OF SOCIETIES



















6-11 May 2018 ISTANBUL

EMBRACING OUR SMART WORLD WHERE THE CONTINENTS CONNECT:

ENHANCING THE GEOSPATIAL MATURITY OF SOCIETIES

Current Results

- 100 to 200 cubic meter Daily ice loss on perunika glacier
- Approximately 2 cm per day movement on glacier shelf
- Nearly 4 cm floor support beam deformation on main guest and labratory housing.

















6-11 May 2018 ISTANBUL

EMBRACING OUR SMART WORLD WHERE THE CONTINENTS CONNECT:

ENHANCING THE GEOSPATIAL MATURITY OF SOCIETIES

Future Potentials

- It is possible conduct a longer period survey on the glacier movement and observe several glaciers in order to create a model for the movements
- It is also possible to try different geomatics techniques in order to determine thier performance in extreme environments
- In cooperation with the remote sensing projects related to the area, ground samples can be provided and in situ spectro radio meter measurements can be performed
- Also densification of a geodetic network is essential for any location based/or related application regarding the area, so the geomatics discipline has a continious potential in the area.















6-11 May 2018 ISTANBUL

EMBRACING OUR SMART WORLD WHERE THE CONTINENTS CONNECT:

ENHANCING THE GEOSPATIAL MATURITY OF SOCIETIES

Special Thanks to

- **Bulgarian Antarctic Institute**
- Istanbul Technical University Rectorate
- Istanbul Technical Universty PolREC Team
- Science Sponsor NETCAD




























6-11 May 2018 ISTANBUL

EMBRACING OUR SMART WORLD WHERE THE CONTINENTS CONNECT:





















5 FIG 8 201

XXVI FIG Congress 2018

6-11 May 2018 ISTANBUL



















