06-11 MAY 2018 EMBRACING OUR SMART WORLD WHERE THE CONTINENTS CONNECT: ENVIRONG THE GEOSPATIAL MATERITY OF SOCIETIES

FIG

2018





The

Man A Vision for a Fully Digital Cadastral Survey System

Anselm Haanen and Trent Gulliver Land Information New Zealand **Overview**



A Vision for a Fully Digital Cadastral Survey System

Replacing plan images with data and its integration into a complete digital cadastral survey network

- 1. Digital cadastral survey process
- 2. Benefits of Digitalisation
- 3. Visualising 2D and 3D surveys

The Cadastral Survey System in New Zealand

- Surveys undertaken entirely by private licensed cadastral surveyors (currently 686)
- Monument based legal cadastre
- Connected to geodetic control system
- Surveyors submit survey datasets / plans to LINZ
- Cadastral survey data managed in Landonline in 2D
- 2.5M primary parcels

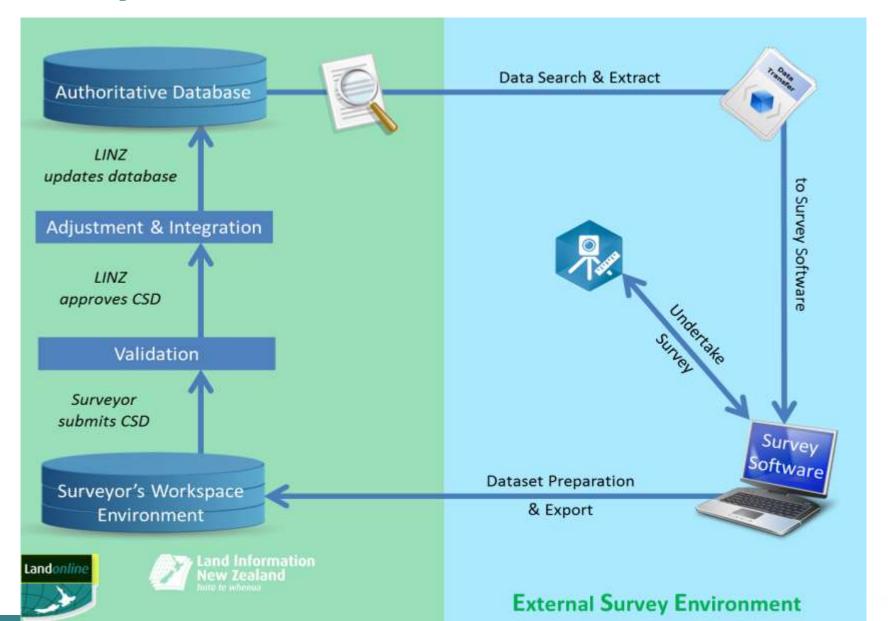
New Zealand

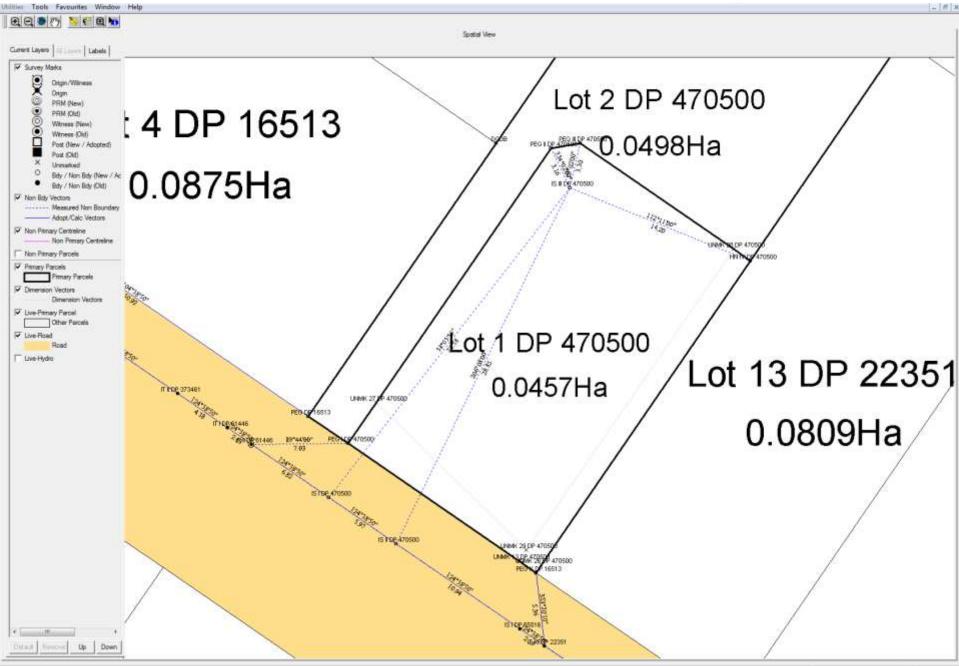
Population: 4.5 million Land area: 268,000 km² Distance from Istanbul: 17,159 km

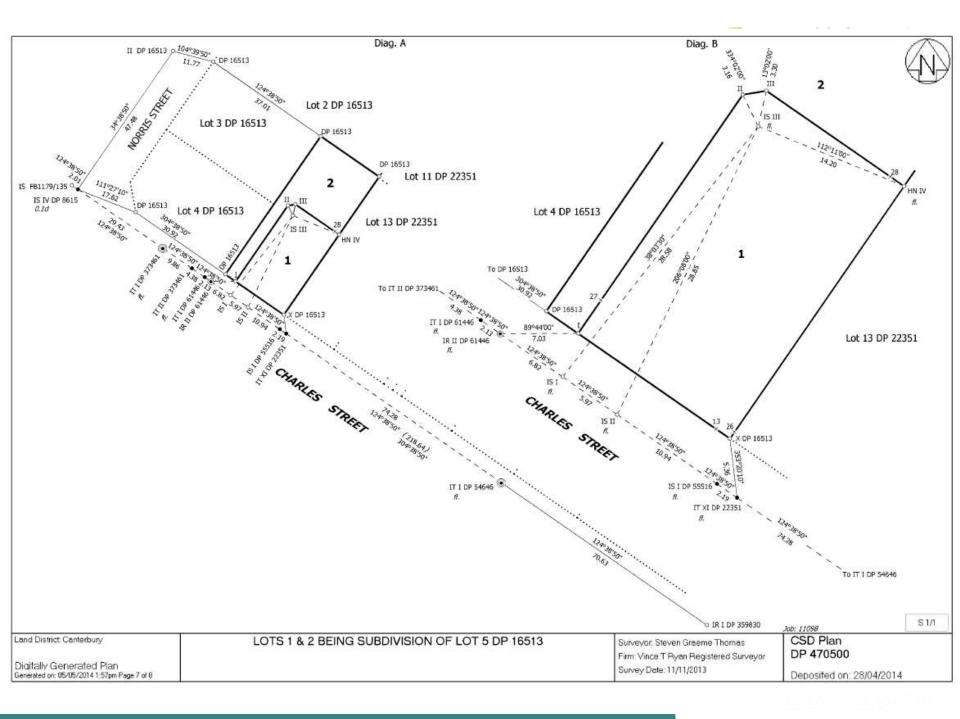


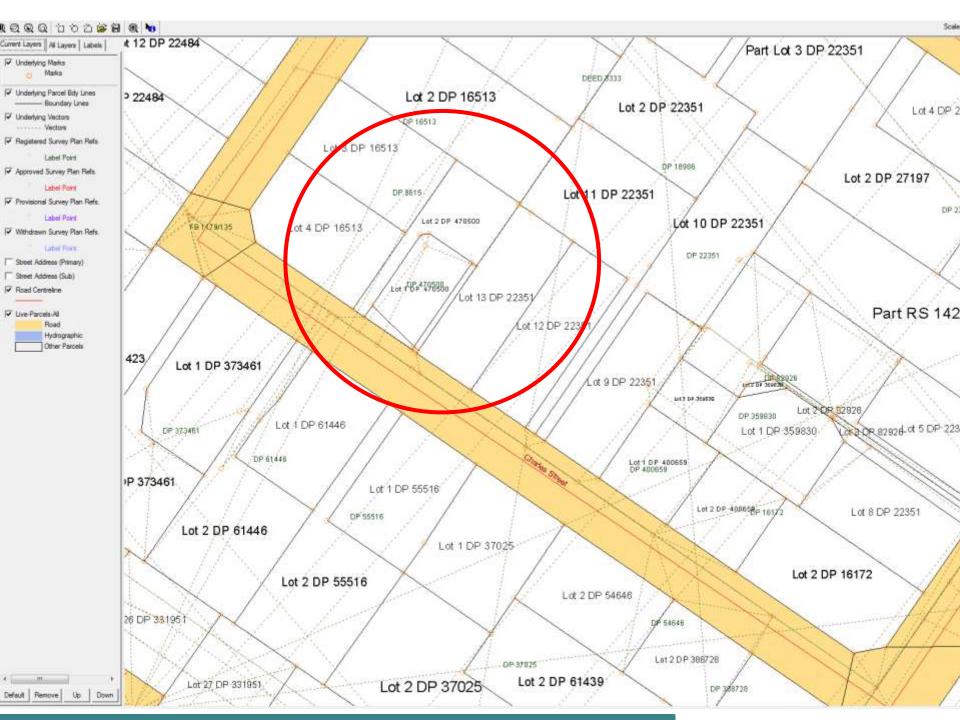
Current Digitisation of the Survey Process









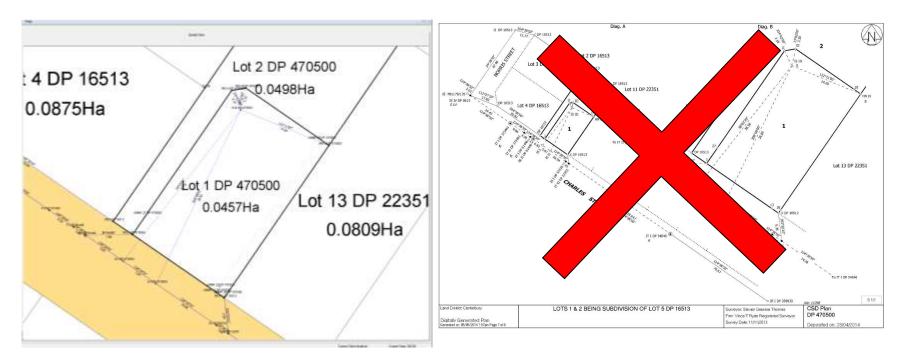






Data Duplicated on Plans:

- Benefits driven by representation of survey in data format
- Plan production adds time and costs

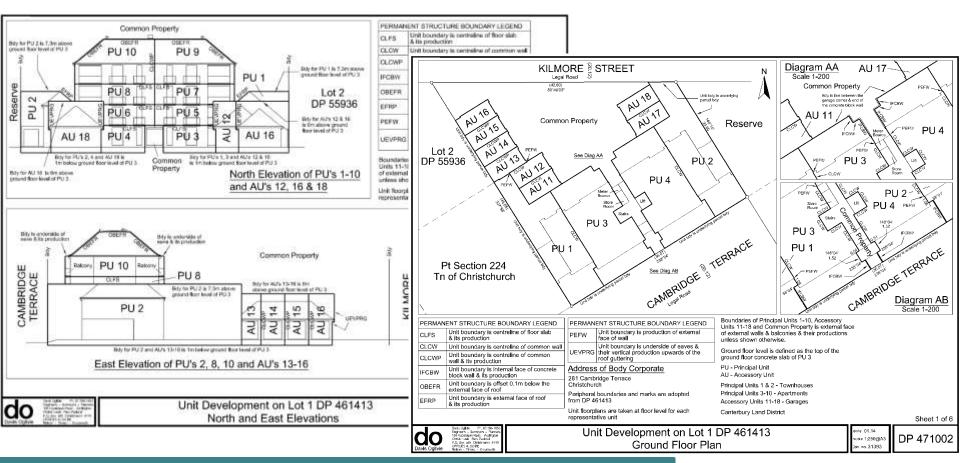


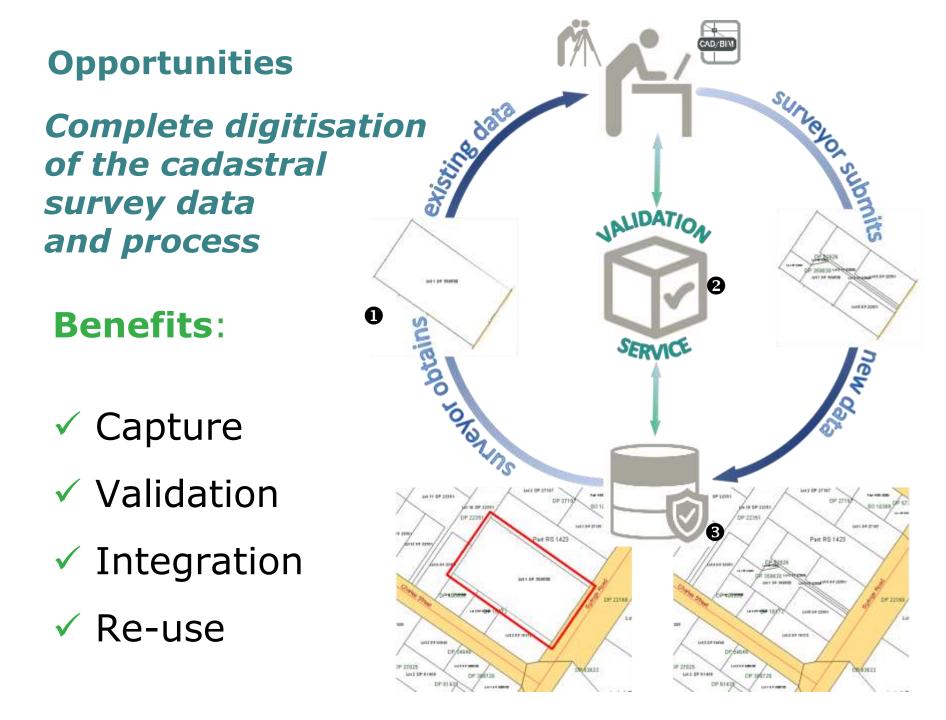
Problem #2



3D Surveys only lodged as plans

- Plans difficult to interpret
- Requires manual validation





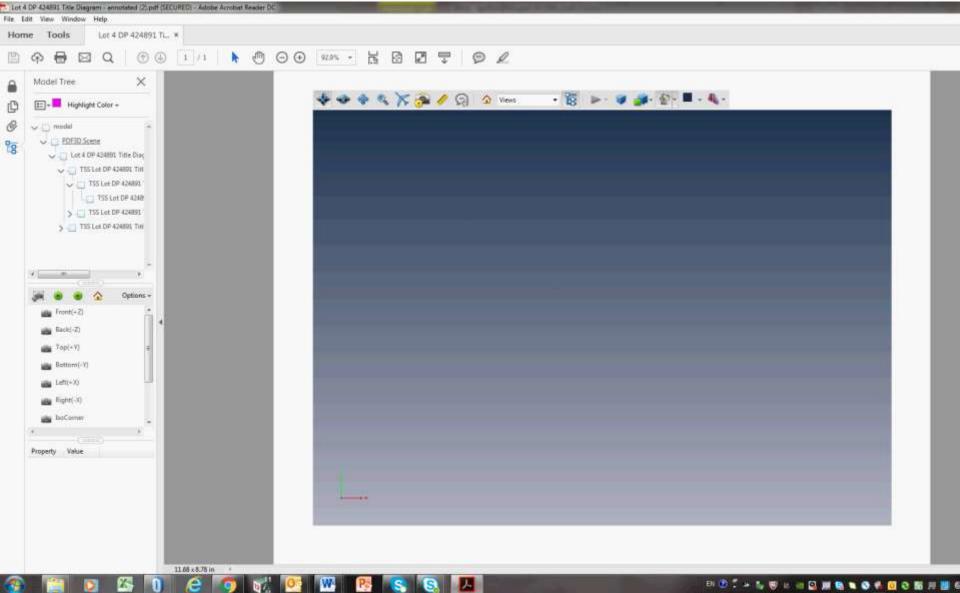


Visualising a Dataset without a Plan

Bridging the Visualisation Gap

- On-the-fly display
- Survey / GIS software
- Automated rendering of the data as a plan
- PDF reader software

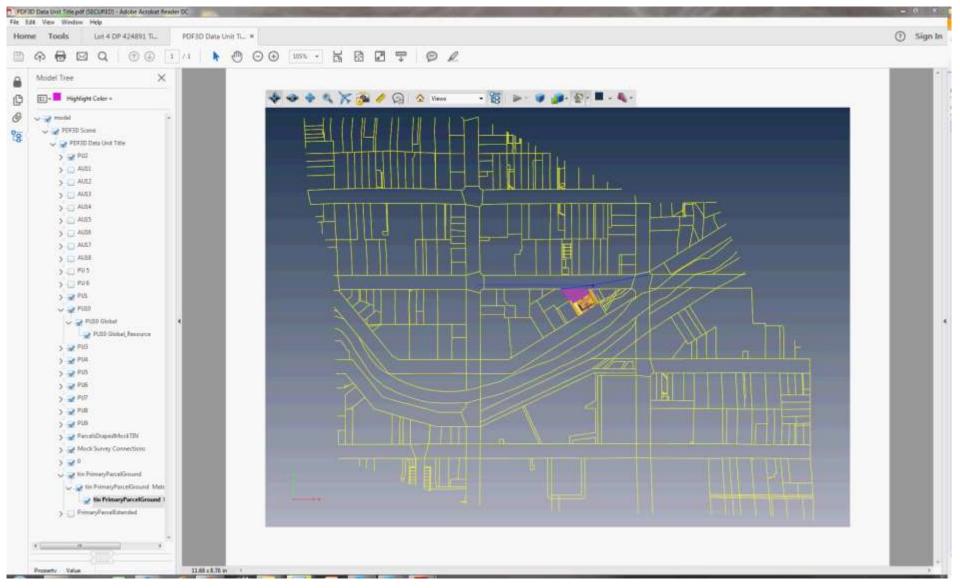




ntw<u>eedatt</u> govinz

Powerful PDFs







06-11 MAY 2018 EMBRACING OUR SMART WORLD WHERE THE CONTINENTS CONNECT: ENHANCING THE GEOSPATIAL MATURITY OF SOCIETIES





A Vision for a Fully Digital Cadastral Survey System

Anselm Haanen and Trent Gulliver Land Information New Zealand

