

Main Supporters

















Open World Data Sharing Information Sharing Everyone can be informed of anything



Main Supporters

VRE VE SEHIRCILI

Topu ve Kodos

Platinum Sponsors

Trimble.





Organized by

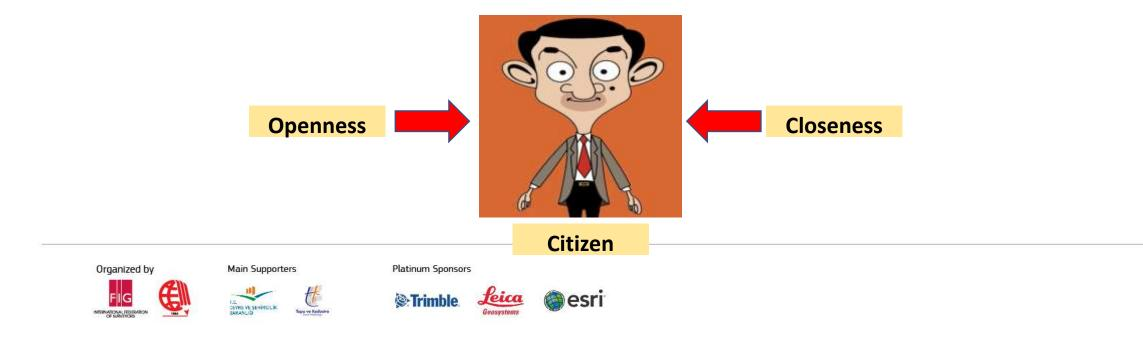
INTERNATIONAL FEDERA

FIG 2018



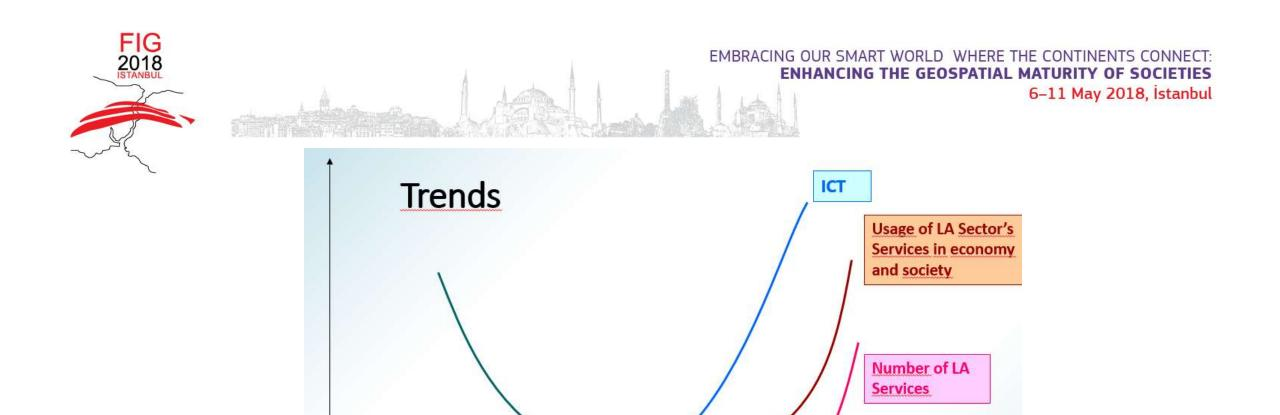
"Accelerated globalism kindles nationalist emotions, which are not compatible with the laws of liberal market economy. Political leaders are not able to resolve this contradiction." (Nick Wilkinson, Former DA-Notice Secretary UK, 2017)

6-11 May 2018, İstanbul









Reaction time


Time

Organized by Main Supporters Platinum Sponsors E F Trimble. IIG CEVRE VE ŞEHİRCILİK. BARANLIĞI INTERNATIONAL FEDERATION Topu ve Kodostro

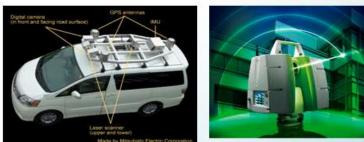


Technological challenges I.

- New sensors, instruments (UAV, LIDAR, Indoor positioning)
- Remote Sensing
- Positioning instead of field measurements
- Smart devices
- Crowdsourcing (FIG Comm. 7. WG 7.3)
- Real-time, change mapping







Organized by

Main Supporters



Platinum Sponsors





Mixed use of polymetric radar and optical satellite images










Hailstorm damages



LPIS blocks of claims of damages and damages detected by the analysis of radar satellite images are coincided well Analysis were carried out within 10 days after the storm (including satellite image purchasing)



ERNATIONAL FE

Main Supporters

ters



Platinum Sponsors







LADM – Land Administration Domain Model

A common LA "language" all around the world

- The most important result in LA in the last decade
- Conceptual model for designing LA systems
- Interface for exchanging information and data between LA systems
- New LADM expansion module for Land Valuation



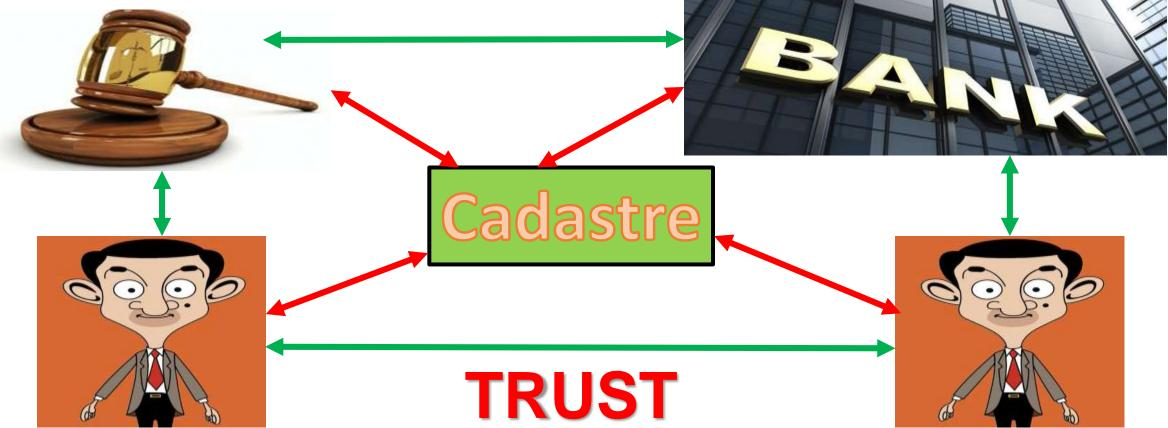


FINTECH in LA

- Blockchain ??
 - High energy requirements
 - Stable (looks like)
 - Private or Public?
 - Other financial techniques (e.g Hashgraph, less energy, faster transactions, mathematically better than blockchain)
 - Scaling (blockchain: 4-7 transactions/sec (comp. with VISA etc.)



LA's Businness Model



Organized by

NTERNATIONAL FEDER

FIG 2018

Main Supporters

RE VE SEHIP

Platinum Sponsors

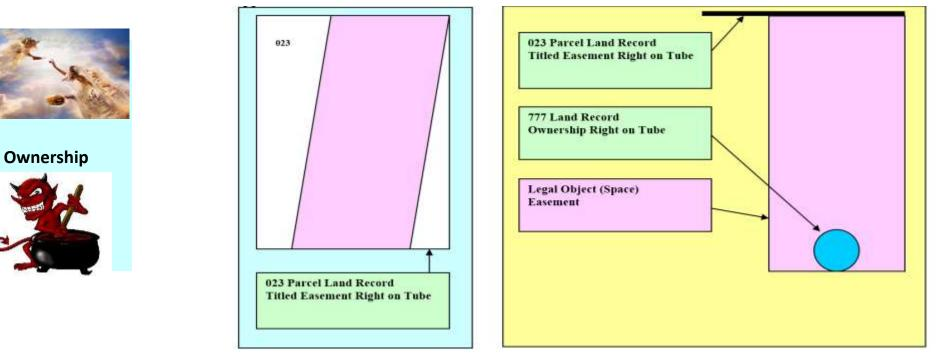
Trimble.







Civil Code of Hungary: "Ownership right on a real-property extends to the air-space above and to the subsurface below it until utilization is possible"



Is there any legal principle, which allows the automated registration of generated rights (intersection, overlapping legal spaces) ?





Main Supporters



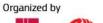




Reasons of Migration (not completely)

- Crisis (Insecurity)
- Climate Change (Insecurity) (Comm. 7. WG 7.2)
- Openness
- Insecurity of Te





Main Supporters





ters



Migration (from hosting countries POV)

- Land Issues
 - Setting issues
 - New forms of Tenure ? (Temporary, Conditional)
 - Land Market Issues
 - Land Valuation
 - Land Development
- Economic issues
 - Does it solve Labor problems?
 - Does it solve Demographic problems?
 - What does it cost, or what is the balance?

esri

• Emotional issues











Conclusion









THANK YOU VERY MUCH FOR YOUR KIND ATTENTION

ENHANCING THE GEOSPATIAL MATURITY OF SOCIETIES

6-11 May 2018, İstanbul

Gyula IVÁN

Chief Adviser on Lands Government Office of the Capital City Budapest Department of Geodesy, Remote Sensing and Land Offices

Contact: ivan.gyula@bfkh.gov.hu See you at: http://ftf@bfkh.gov.hu

