



For 125 years, a group you've never heard of has been helping create a common language for the world's place – geographical name










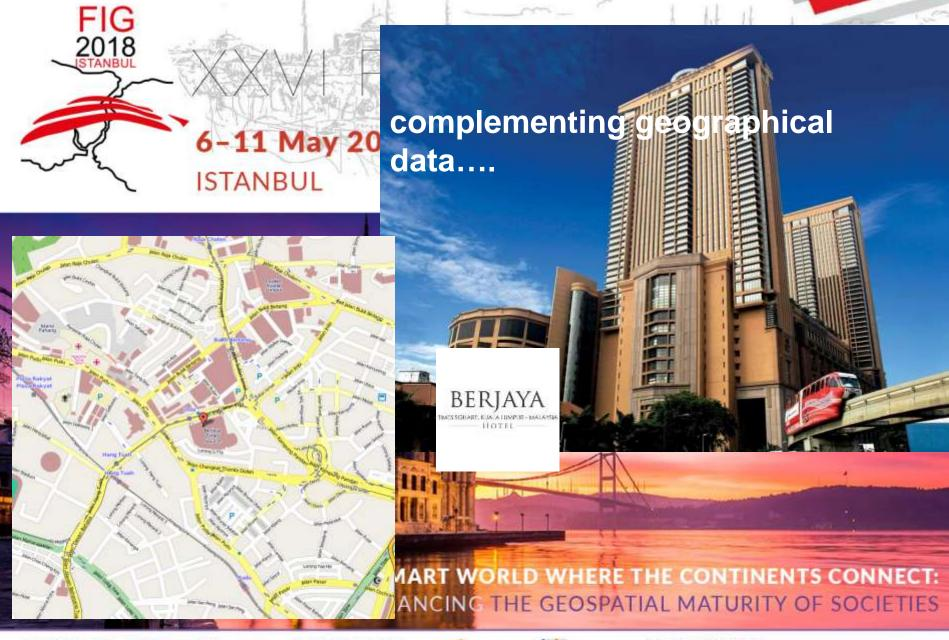












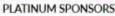


















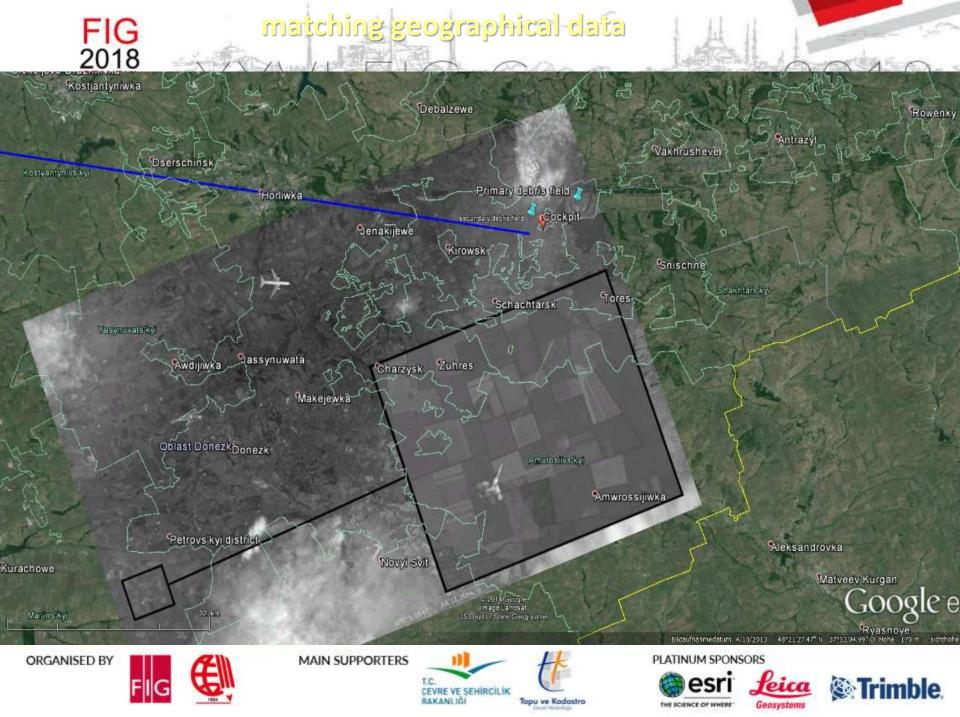
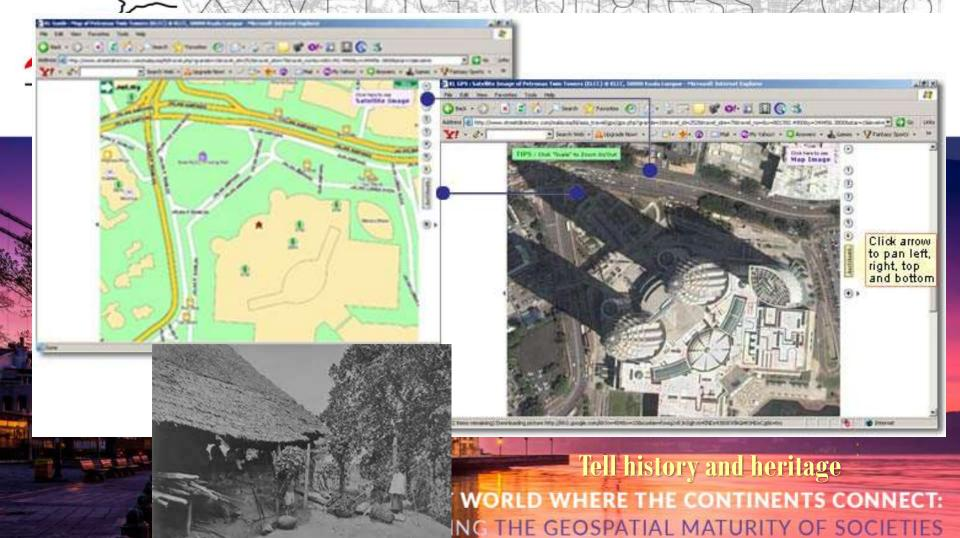


FIG 2018 depicting geographical data

ORGANISED BY




PLATINUM SPONSORS















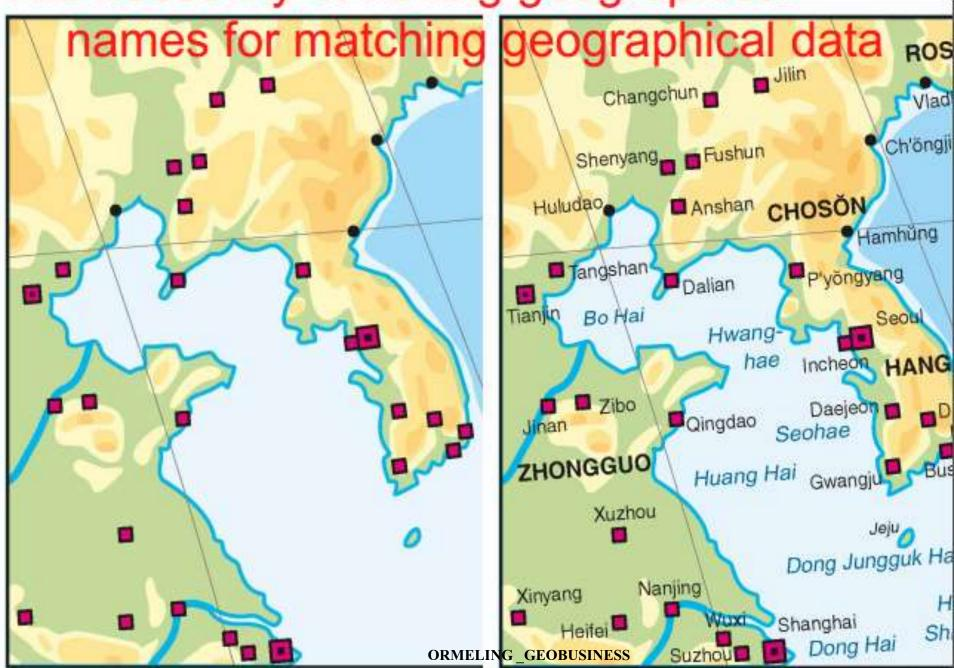






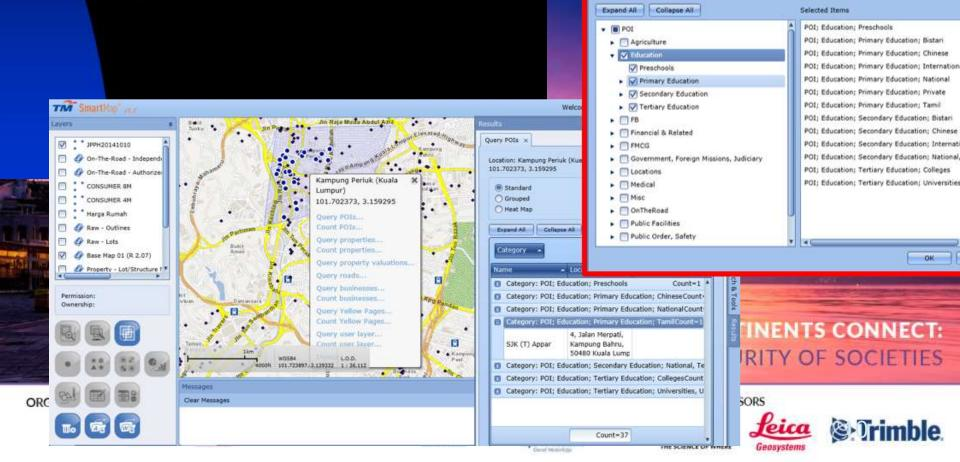


The necessity of having geographical



GIS operations

 Querying, buffer and overlay operations on the basis of named objects are possible on the basis of place name standardization





STANDARDISATION OF PUBLIC GEOGRAPHICAL NAMES IN MALAYSIA

MALAYSIAN NATIONAL COMMITTEE ON GEOGRAPHICAL NAMES (MNCGN)

- > Established on 11 September 2002 by the Malaysian Cabinet
- ➤ Responsible to coordinate geographical naming activities in Malaysia
- ➤ Chaired by the Director General of Surveying and Mapping Malaysia

 National Technical Committee on Geographical Names (NTCGN)

> Working Group - Policy & Geographical Names Updating

 Working Group – Geographical Names Database & Gazetteer

Working Group – Names of Island
 & Geographical Entities











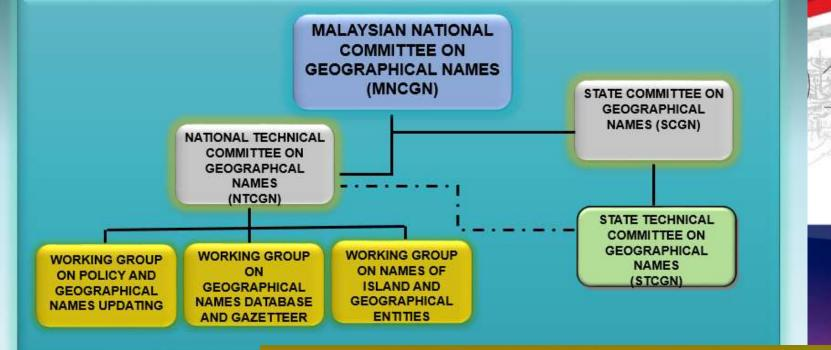












MNCGN RESPONSIBILITIES



Thursda

2018

Formulating national guidelines for the determination of geographical names

Developing the National Geographical Names Database and Gazetteer

Promoting the use of official names Coordinating the input of national nomenclature activities with those at the international level



JKNG National Programs

Integration of geographical names into

topographic map updating process 6-11 May 2018

ISTANBUL



REFLECTING NATIONAL IDENTITY

Towns:

- Jesselton

 Kota Kinabalu
- Maxwell Hill
 Bukit Larut





Tinggi Dari Paras Laut







UNGEGN – UN Geographical Experts on Geographic Names

