Improving Land Rights: A Model for Determining Compensation Package (Compacal-G) for Compulsorily Acquired Land in Ghana

ASENSO-GYAMBIBI, Daniel[,] KUMI-BOATENG, Bernard MIREKU-GYIMAH, Daniel (Ghana)

Key words: compulsory acquisition, compensation, geo-spatial, statistical model, resources

ABSTRACT

Ghana's economy accelerated to 8.1 % in 2017, driven by the mining and oil sectors, making it the fastest growing African economy, trailing only Ethiopia. Industry's growth is expected to improve to 9.7 % in 2019. These growth rates are expected to translate into the improvement and growth of Industry and infrastructure (SDG 9), which requires large tracts of land. The growth of the mining sector also requires large tracts of agricultural lands. However, 80 % of the land in Ghana are customarily owned. This requires government to compulsorily acquire land for public good to improve life on land (SDG 11 & 15). Government must also pay fair and adequate compensation to land losers as required by the Constitution of Ghana. Over the years, these acquisitions have been met with violence, tension and litigations due to unfair, inadequate and non-transparent compensations. When compensations are paid, they are delayed due to data acquisition and processing challenges. This promotes inequity, loss of livelihood and poverty. This study set out to identify compensable agricultural resources by applying modern geo-spatial technologies to create a geo-database of major resources in the sixteen regions in Ghana. A Cost Centre and "linear regression model" was generated by adequately costing all the elements for developing the resources. The process was inclusive of major stakeholders and was scientifically done in accordance with best practice. The computerised model package, COMPACAL-G was developed to ensure fair, adequate and transparent compensation that promotes equity (SDG 10), ensures sustainable livelihood for vulnerable farmers and mitigates poverty (SDG 1). COMPACAL-G ensures faster data acquisition, processing, assessment of fair, transparent and prompt compensation calculation, which the present system fails to address. COMPACAL-G can be used to undertake desk top preliminary assessment of possible compensation figures prior to acquisitions. This enables compensation to be adequately factored into project costs at the inception stage.

Improving Land Rights: A Model for Determining Compensation Package (Compacal-G) for Compulsorily Acquired Land in Ghana

ASENSO-GYAMBIBI, Daniel[,] KUMI-BOATENG, Bernard MIREKU-GYIMAH, Daniel (Ghana)

1. INTRODUCTION

In Ghana, more than 80 % of the land is owned by customary tenure while land owned by the state is less than 20 % (Adu Gyamfi, 2012). The population of Ghana has grown from 8.5 million in 1970 to 25 million in 2010, an increase of over 194 % at an average growth rate of 4.7 % annually (Obeng-Odoom, 2010). In the wake of Urbanisation and increasing demand for social infrastructure, the government has to provide public facilities and infrastructure that ensure safety and security, health and welfare, social and economic enhancement, and protection and restoration of the natural environment.

An early step in the process of providing infrastructure and public facilities is the acquisition of sufficient land. Government can compel owners to sell their land in order for it to be used for specific purposes. This power of government to compulsorily acquire private land is popularly referred to as "Power of Eminent Domain" (FAO, 2008a). The constitution of Ghana guarantees the rights of individuals to own property, hence prompt, adequate and fair compensation must be paid if government wants to exercise the "Power of Eminent Domain" to access land for public good.

Compensation is the amount required to put the dispossessed landowner in the same position as if his property had not been acquired. Compulsory acquisition therefore requires the determination of the right balance between the public need for land on the one hand, and the provision of land tenure security and the protection of rights on the other hand (FAO, 2008a). Problems arise when compulsory acquisition and compensation is not done well and may lead to:

- (i) Litigation: appeals against unfair compensation processes may delay critical government projects and result in budgetary overruns;
- (ii) Corruption: lack of a transparent process gives room for public officers to influence the amount of compensation; and
- (iii) Tenure insecurity: confidence in tenure security is lost and investment in land becomes unattractive to the business community.

King and Sumbo (2015) reported that in some instances of compulsory acquisition, due process was not even followed, let alone payment of adequate, fair and prompt compensation. The document also contended that the 1992 constitution does not also define prompt, fair and adequate compensation. In Ghana, the Land Valuation Division (LVD) of the Lands Commission (LC) is required to make an assessment of fair and adequate compensation. In practice, the values from the LVD are always small (Mireku-Gyimah, 1997). Typically, there are differences in compensation determined by LVD and their counterparts in the private sector. There may have been some fundamental reasons for private sector valuers to be quoting higher amounts than the LVD (Anim-Odame, 2011). The process is perceived not to

A Model for Determining Compensation Package (COMPACAL-G) for Compulsorily Acquired Land in Ghana (10258) Daniel Asenso-Gyambibi, Bernard Kumi-Boateng and Daniel Mireku-Gyimah (Ghana)

be transparent. The process does not promote equity. The lack of standards in calculating compensation creates conflicting outcomes and allows corrupt officials to provide favourable compensation to those who are influential or offer bribes. The poor and vulnerable that have less negotiating power are likely to be disadvantaged (FAO, 2008b). Akrofi and Whittal (2013) recommended that the general policy on compulsory acquisition needs review and payment of compensation requires further investigation. While compensation is based on financial equivalence of only the loss of the land and resources on it, it is argued that is not enough to replace what the landowner would lose, especially vulnerable but hard working farmers. Specifically, the study aimed at deriving a model for crop compensation when agricultural lands belonging to the vulnerable in society are lost.

The objectives of the study were to:

- (i) identify various crop resources on the land using remote sensing, GPS and GIS Technologies; and
- (ii) develop a model for the estimation of fair and transparent compensation package for compulsorily acquired lands (COMPACAL-G).

2 MATERIALS AND METHODS

2.1 Study Area

Ghana is a country in West Africa, south of the Sahara. It consists of sixteen region. Lake Volta, the largest artificial lake on the planet dissects the country as seen in figure. The horizontal width of Ghana is approximately 329.21 km and the vertical Length is 557.7 km (Anon). Ghana produces a variety of crops in various climatic zones which range from dry savannah to wet forest and which run in east-west bands across Ghana (Clark, 1994), (Figure 3.1). Ghana's agriculture has been subsistence since independence and basically depends on the weather. Agriculture has been the backbone of the Ghanaian economy since independence in 1957 (Wayo-Seini *et al.*, 2003; Aryeetey, 2007 and McKay and Aryeetey, 2004), until 2014. According to Ministry of Food and Agriculture in Ghana, out of a Total Land Area (TLA) of 23 853 800 hectares, Agricultural Land Area (ALA) represents 56.9 % (Anon, 2016).

Agriculture is predominantly on a smallholder basis in Ghana and the main system of farming is traditional, with hoe and cutlass as the main farming tools. About 90 % of farm holdings are less than 2 hectares in size, although there are some large farms and plantations, particularly for rubber, cocoa, oil palm and coconut and to a lesser extent, rice, maize and pineapples (Amissah, 2018). Out of the total agricultural land area, only 7 846 551 hectares (57.6 %) are under cultivation leaving 5 781 628 hectares (42.4 %) uncultivated. Also, only 30 269 (0.2 %) of the agricultural land area is under irrigation (Anon, 2016 and Anon, 2010a).

2.2 Materials and Methods

2.2.1 Materials

- The following materials were used to obtain data on agricultural resources for the study area:
 - (i) Satellite imagery, drone, aerial photographs and existing maps to identify various resources on land (ii) Global Position System (GPS) (iii) Drone

The following were the software used in the study: (i) ArcGIS (ii) Visual Basic

(iii) STATA (statistical software (iv) Microsoft MySQL

A Model for Determining Compensation Package (COMPACAL-G) for Compulsorily Acquired Land in Ghana (10258) Daniel Asenso-Gyambibi, Bernard Kumi-Boateng and Daniel Mireku-Gyimah (Ghana)

2.2 Methods

2.2.1 Conceptual framework of the Study

Figure 2.1 shows the conceptual framework of the study. Primary and secondary data were collected and stored unto a workstation. Land resources database were generated by means of ArcGIS. Data integration was undertaken and a GIS database created. A Cost Centre (CC) was built for the various land resources and the compensation model developed. A programme was developed for easy and efficient management of the database for the COMPACAL-G model.

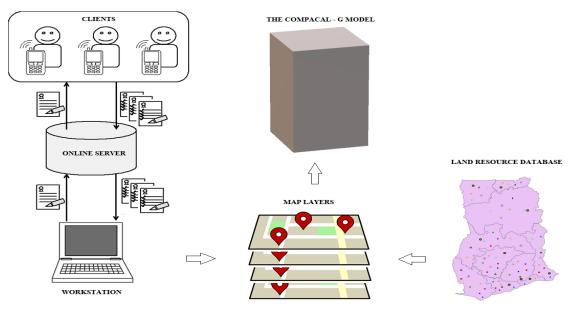


Figure 2.1 Conceptual framework of study

2.2.2 Determination of Resources

Land cover is a fundamental variable in many scientific studies such as resource investigations (Chen *et al.*, 2018). The use of classifications is an efficient way to extract land cover information from remote sensing images (Fritz *et al.*, 2009). Remote sensing and other survey applications were employed to determine compensable agricultural resources. By means of satellite images, pixel-based classification approach was used to extract land cover information from different remote sensing images.

Data on crops cultivated in Ghana was also gathered from several websites including the sixteen (16) regional webpages of the Ministry of Food and Agriculture (MOFA). Data was also obtained from reliable institutions and organisations such as Ministry of Food and Agriculture, CSIR-Crops Research Institute (CSIR-CRI), CSIR- Savanna Agricultural Institute (CSIR-SARI), CSIR-Oil Palm Research Institute (CSIR-OPRI), Cocoa Research Institute of Ghana (CRIG), Rubber Plantation Ghana Limited (RPGL), Association of Eastern Region Rubber Out growers (AERRO) and other farmer organisations. Interviews and focus group discussion was held with stakeholders, including the Lands Commission.

With the satellite imagery data, drone surveys, ground truthing with GPS/ RTK and Open

A Model for Determining Compensation Package (COMPACAL-G) for Compulsorily Acquired Land in Ghana (10258) Daniel Asenso-Gyambibi, Bernard Kumi-Boateng and Daniel Mireku-Gyimah (Ghana)

Data Kit (ODK) Collect applications, semi-automatic image analysis was carried out. This was supported with data from MOFA, Research Institutes and other relevant agencies. By means of GIS, classification was carried out, land cover and land use maps were generated. With these maps, thematic layers were generated in the GIS environment. Attribute data on land resources and other ancillary data were integrated with the thematic layer map and a Land Resource Geo-database was created. The process enabled data to be easily transmitted to a server for data processing. Where digital data was not sufficient, paper maps and ground survey methods were applied to improve the database. Ground survey methods included the use of GPS/RTK. From the land resource database, the major resources were identified for consideration in developing compensation and the COMPACAL-G model. Figure 2.3 shows the flow chart for creating the land resource geo-database.

2.2.3 Cost Centre (CC) Development

This study used quantitative methods to build Cost Centre (CC) for the various activities that go into developing the various resources identified using Visual Basic. Calculating compensation first of all required right determination of the direct cost input in the various resources on the land as well as the right market value of the land. Compensation can only be considered fair if all the various items, elements, activities and inputs on the acquired land, including intangibles and inconveniences are properly priced. Farmers in the cultivation of the various crops were engaged at community levels and market centres. Recognised farmer Associations were also engaged. Data was obtained from Agricultural Research Institutes and Ministry of Food and Agriculture (MOFA). Land values within the CC can experience minor variations based on location. The average agricultural land values was used in the study. The dollar to cedi exchange rate at time of developing the cost centre in July, 2018 was US1.00 =GH¢4.80. From the CC, a mathematical equation was derived. The economic life span of each crop was obtained from research institutes and farmers. The data was used to compute the maximum economic life span yield of the various resources (Table 3.3). Data on the revenue from the major crops were also obtained from research institutes and corroborated by farmers interviewed. The data on crop yield was used to compute expected future income to farmers.

2.2.4 Statistical Modelling

Statistical analysis was carried out to estimate the relationship between the variables in the CC using STATA. Regression analysis was the statistical method used to examine the relationship between the dependent variable, "compensation" and the independent variables, *i.e.* farm operation costs. The analysis was also intended to understand which factors impacted most on compensation calculation and which can be ignored. The analysis established the statistical significance of the model.

2.2.5 MySQL COMPACAL-G Programme

A computer programme was developed to run the COMPACAL-G model. The visual studio was used to develop the front end or the interface. The Visual Studio was connected to the database (MySQL -WAMP) by source code. Visual Basic (VB) was the programming language used for executing all the codes in this application to give an efficient system. Figures 3.2 show MySQL interfaces for compensation calculation database.

Literature Review and Available Maps Study

A Model for Determining Compensation Package (COMPACAL-G) for Compulsorily Acquired Land in Ghana (10258) Daniel Asenso-Gyambibi, Bernard Kumi-Boateng and Daniel Mireku-Gyimah (Ghana)

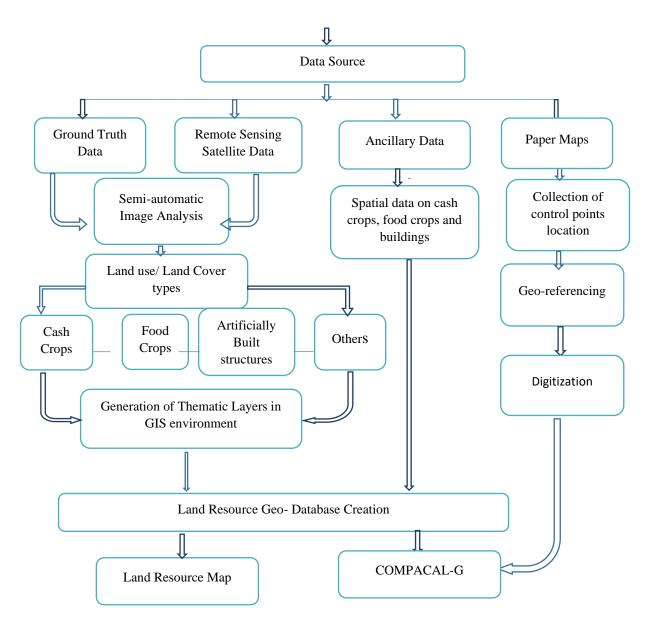


Figure 2.3 Flow Chart for Determination of Land Resource Database

3 RESULTS AND DISCUSSION

3.1 Land Resource Geo-Database

Figure 3.1 and Table 3.1 show the distribution of major crop resources in Ghana. Table 3.2 shows the Cost Centre (CC)

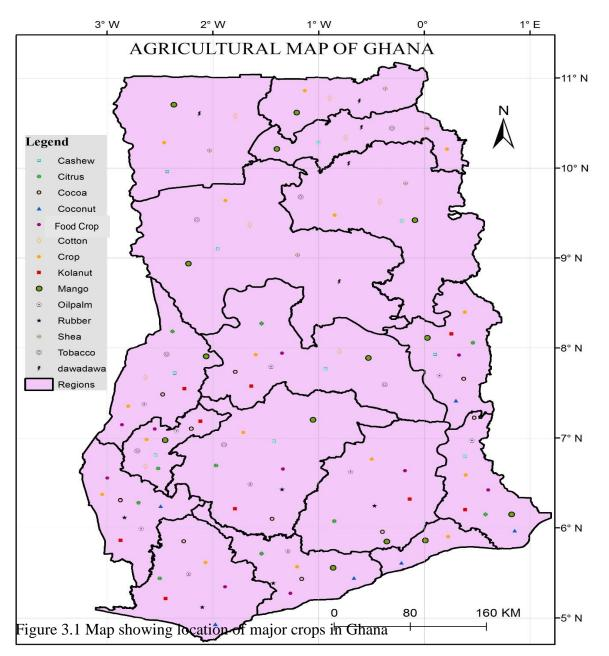


Table 3.1 Regional Distribution of Crops in Ghana

Region	Cashew	Citrus	Cocoa	Coconut	Coffee	Cotton	Food Crops Cron	Kolanut	Mango	Oilpalm	Rubber	Shea	Tobacco	Dawadawa
Ashanti	×	✓	×		V		<	×	<	<	V		V	

Ahafo	~	×	×		~	×	×	×	×	×			~	
Bono	×	×	*		~	V	V	V	V	V			~	
Bono East	×	×	*		~	V	V	V	V	V			~	
Central	×	×	*	~		V	V	V	V	V	×			
Eastern		×	~		~		×	×	×	×	×			
Greater Accra				~			×		×					
Northern					~	×	×		×			×		~
North East	×	×		~			V		×	×	×		~	
Oti	×	×	*	~	~		V	V	V	V				
Savannah	×				<	×	×		V			×		~
Upper East						<	<		<			<		~
Upper West	<					V	V		V			∢		~
Volta	<	×	V	~	✓		<	×	×	<				
Western		<	×	~	<		~	<		~	<			
Western North		V	V	<	~		×	V		<	<			

No	Farm Operation Cost Up to Maturity of Plant per hectare	Cocoa	Oil Palm	Rubber	Yam	Banana	Plantain	cassava	Maize	Vegetables	Citrus
А	Land Acquisition										
	Land Owner's Charge	781.25	781.25	781.25	260.43	520.83	520.83	260.43	520.83	260.43	520.83
В	Land demarcation, plan preparation and documentation	1200.00	1200.00	1200.00	1200.00	1200.00	1200.00	1200.00	1200.00	600.00	1200.00
С	Land Preparation for farming										
	Bush clearing: 15 days x US\$ 10.42/day	156.30	156.30	156.30	156.30	156.30	156.30	156.30	156.30	156.30	156.30
	Tree felling (chain saw) 2 days @\$130/day	260.00	260.00	260.00	260.00	260.00	260.00	260.00	260.00	260.00	260.00
	Burning: 3 days @ US\$ 17.36	52.08	52.08	52.08	52.08	52.08	52.08	52.08	52.08	52.08	52.08
	Clearing and re-burning: 5 days x	105.00	105.00	105.00	105.00	105.00	105.00	105.00	105.00	105.00	105.00
	US\$21.00										
D Seeds/Corns/	Sticks/Sucker										
	Nursed cocoa seedlings (1 125 @\$	450.00	-	-	-	-	-		-	-	-
	0.40/seedling)										
	Nursed oil palm seedlings(150@	-	150.00	-	-	-	-		-	-	-
	\$0.10/seedling)										
	Rubber seedlings: 1 125 stumps @\$0.15	-	-	168.75	-	-	-		-	-	-
	Yam (750 @ \$0.42 /corn)	-	-	-	315.00	-	-		-	-	-
	Banana suckers (750 @ \$0.42)	-	-	-	-	315.00	-		-	-	-
	Plantain sucker (750 @ \$0.63)	-	-	-	-	-	472.50		-	-	-
	Cassava sticks (75 head loads @ \$2.00-	-	-	-	-	-	-	150.00		-	-
	/headload										
	Maize (7.5 kg @\$10/ kg)	-	-	-	-	-	-		75.00	-	-
	Vegetables (nursed seedlings)	-	-	-	-	-	-		-	150.00	-
	Citrus (150 @ \$1.0/seedlings)	-	-	-	-	-	-		-	-	150.00

Table 3.2a Cost Centre

No	Farm Operation Cost Up to Maturity of	Cocoa	Oil Palm	Rubber	Yam	Banana	Plantain	Cassava	Maize	Vegetables	Citrus
	Plant per acre (0.41 ha)									C	
D	Planting										
	Bed raining 10 days @ \$10.00/day	-	-	-	100.00	-	-	-	-	-	-
	Mounds raining 20 days @ \$10.00/day	-	-	-	200.00	-	-	-	-	-	-
	planting 20 day @ \$10.00/day	200.00	200.00	200.00	200.00	200.00	200.00	200.00	200.00	200.00	200.00
E	Farm maintenance										
	Cash crops										
	(10/20 x weeding @ \$40.00/weeding)	500.00	500.00	1000.00	-	-	-	-	-	-	-
	Food crops										
	(5/10 x weeding @ 200/weeding)	-	-	-	500.00	500.00	500.00	500.00	500.00	500.00	500.00
	Pesticides, fertilizer)	500.00	375.00	375.00	125.00	125.00	125.00	125.00	125.00	125.00	125.00
	Extension services	500.00	500.00	500.00	-	-	-		-	-	-
	Sub-total	4 704.63	4 279.63	4 798.38	3 473.81	3 434.21	3 591.71	3 008.81	3 194.21	2 408.81	3 269.21
	CONTINGENCY (10% of sub-total A)	470.46	427.96	479.84	347.38	343.42	359.17	300.88	319.42	240.88	326.92

Table 3.3b Cost Centre

Crop Resource	Economic yield/ha/year	Maximum Economic lifespan
	(US\$)	in years
Cocoa	2 375.00	54
oil palm	1 916.67	34
rubber	1 237.50	34
yam	2 238.55	1
banana	1 041.67	22
plantain	1 250.00	22
cassava	2 128.65	1
maize	2 724.48	1
vegetables	1 694.80	1
citrus	520.00	22

Table 3.3 Maximum Economic Lifespan and Economic yield of crop resources

Exchange rate 1 US = GH¢4.80 (July 2018)

3.2 Mathematical Modelling for COMPACAL-G

The CC was used to compute the compensation (reimbursable cost) for the crop resources on the land. The farmer or land owner is thus fully reimbursed for all financial inputs. The defining mathematical equation from the CC is therefore formulated in terms of elementary algebra as:

 $T_{1} = X_{1}Cc_{1} + X_{2}Cc_{2} + \dots + X_{n}Cc_{n} + (\sum_{i=1}^{n} X)C_{G} + (\sum_{i=1}^{n} X)C_{I}$ $T_{1} = X_{1}Cc_{1} + X_{2}Cc_{2} + \dots + X_{n}Cc_{n} + (\sum_{i=1}^{n} X_{i})(C_{G} + C_{i})$ where 1.2

1.1

 $Cc_{1,}Cc_{2,...}Cc_n = Cost per hectare of reimbersable crop resource X_{1,}X_{2,...,n} X_n = No of hectares of reimbersable crop resource$

 $C_G = Contigency \ cost \ per \ hectar$ $C_I = Inconvenience \ cost \ per \ hectare$

3.3 Compensation for Future profits (Return on Investments)

The second package has to do with the compensation for future income for crop resources. This must be adequately taken care of especially for cash crops that take longer than one (1) year to mature. This conforms to best practice as is done in New Zealand, UK and USA. This is to be selectively applied for economic crops according to their economic life span. It must be emphasised that, the enumeration method for crops compensation practiced in Ghana by Lands Commission does not take sufficient care of future income. This puts farmers at a disadvantage, creates tension, insecurity and loss of livelihood. The mathematical model for compensation for future profits is given as:

$$T_{3} = X_{1}F_{\nu 1}(P/Ai, n) + X_{2}F_{\nu 2}(P/Ai, n) + \dots + X_{n}F_{\nu n}(P/Ai, n)$$
 1.3

Where P/Ai = Present of Annual income

A Model for Determining Compensation Package (COMPACAL-G) for Compulsorily Acquired Land in Ghana (10258) Daniel Asenso-Gyambibi, Bernard Kumi-Boateng and Daniel Mireku-Gyimah (Ghana)

 $F_{v2...}F_{vn=}$ Future Value of Crop per hectare per year

n = number of years of economic life

i =interest rate

The Net Present Value (NPV) of Future Projected Income $[F_{v1}(P/Ai, n)]$ for each crop is derived from financial Capital Budgeting model (Jaggerson, 2013):

NPV =
$$Xc \sum_{t=0}^{n} \frac{R_t}{(1+i)!}$$

1.4

Where $R_t = \text{net cash inflow} - \text{outflows per hectare per year (Annual yield)}$

Xc = no of hectares of crop

i = return on investment (ROI), t = *economic life span* of crop

3.4 Statistical Significance of the COMPACAL-G Model

Table 3.4 provides the results of the regression analysis using data in the Cost Centre. In Regression analysis, the probability value (p-value) for each term tests the null hypothesis that the coefficient is equal to zero (no effect). A low p-value (< 0.05) indicates that the null hypothesis can be rejected. In other words, a predictor that has a low p-value is likely to be a meaningful addition to the regression model because changes in the predictor's (independent) value are related to changes in the response (dependent) variable. Conversely, a larger p-value suggests that changes in the predictor are not associated with changes in the response. Since the p-values for the various predicted variables are small (< 0.05 in Table 3.4), the predicted or independent variables contribute significantly in computing compensation, therefore the result is statistically significant. The COMPACAL-G model therefore indicates that for every additional predictor variable, the compensation value, T increases. The COMPACAL-G model, equation 1.2, hence satisfies a Linear Regression Model.

Table 3.4 Regression Analysis of COMPACAL-G Model of Cost Centre

Serial	number: 50	012041632					
Licer	ised to: Da	ara N. Lee					
	Ec	conomics					
lotes:							
1. (/v:	t option or	-set maxvar-) 5000 maxim	um variak	oles		
import excel	L "E:\final	cost centre.	xlsx", sheet	("Sheet1') firstro	w	
regress Comp	ensation La	andAcquisitio	n Landdemarc	ation Lar	dPreparat	tion SeedsCo	rnsSticksSu
nsionservice	28	-			-		
ote: LandPrep	paration omi	itted because	of collinea	rity			
Source	ss	df	MS	Num	wher of ob	os = 10	
						2) = 8635.36	
Model	9143690.0	5 7 130	6241.52		b > F	= 0.0001	
Residual	302.53305	56 2 151	.266528	R-s	squared	= 1.0000)
				Adj	R-square	ed = 0.9999	•
Total	9143993.1	18 9 101	5999.24	Roc	ot MSE	= 12.299	•
Con	pensation	Coef.	Std. Err.	t	P> t	[95% Conf	. Interval]
	-						
	quisition	1.354068	.0541092	25.02	0.002	1.121255	1.586881
	emarcation	1.32	.0289891	45.53	0.000	1.19527	1.44473
Landri SeedsCornsStic	reparation	1.286379	(omitted) .0364259	35.31	0.001	1.129651	1.443107
Seedscornsstric	Planting	1.338492	.0613421	21.82	0.002	1.074558	1.602425
Ma	intenance	1.321261	.0348138	37.95	0.001	1.171469	
Pesticidesf		1.419491	.1643312	8.64	0.013	.7124307	
Extensio	nservices	1.23484	.1105114	11.17	0.008	.7593476	1.710332

A Model for Determining Compensation Package (COMPACAL-G) for Compulsorily Acquired Land in Ghana (10258) Daniel Asenso-Gyambibi, Bernard Kumi-Boateng and Daniel Mireku-Gyimah (Ghana)

FIG Working Week 2020 Smart surveyors for land and water management Amsterdam, the Netherlands, 10–14 May 2020

$\leftarrow \rightarrow \circ \circ \circ \circ$	localhost/phpmyadmin/#PMAURL-2	sql.php?db=calculator8	table=calculator_de	ails&server=1&tar	get=&token=a74f	296fecf177d6	ifeef52b40d184d	:50 5	L B	
php MyAdmin	← 🗐 Server: mysql wampserv	er » 🍵 Database: calcula	itor » 🔝 Table: calci	ilator_details						~
<u>∧</u> ≥ 0 0 c	🔲 Browse 🦌 Structure	🔄 SQL 🔍 Sea	rch 👫 Insert	🛃 Export	📕 Import 🔳	Privileges	🥜 Operatio	ons 🕮 Triggers		
(Recent tables) V	Sort by key: None	~								
New	+ Options									
e-a calculator		Date	Name_of_Owner	Location	Total_Hectares	Total_Cost	No_of_Years	Resources	Compensa	tion
+ calculator_details	🗌 🥜 Edit 👫 Copy 🥥 Delet	e 04/09/2019 12:01:38 PM	daniel	fumesua	2	500	3	COCOA PLANTAIN		
information_schema	🗌 🥜 Edit 👫 Copy 🥥 Delet	e 7/17/2019 10:18:56 AM	Kofi Asante	Pawkoso	2	\$340	3yrs	RUBBER, MAIZE,	11609.02	
mysql performance_schema test	🗌 🥜 Edit 👫 Copy 🥥 Delet	e 04/09/2019 12:01:38 PM	daniel	fumesua	2	500	3	COCOA PLANTAIN	11900	
	🗌 🥜 Edit 👫 Copy 🥥 Delet	e 6/1/2019 3:51:53 PM	Kwame Ansong	Kokobra	3	\$480	6yrs	oil Palm, plantain, Yam,	15507.43	
	🗌 🥜 Edit 引 Copy 🥥 Delet	e 5/23/2019 10:18:56 AM	Francis Ansah	Fumesua	3	\$430	4yrs	OIL PALM, PLANTAIN,	18205.225	
	🗌 🥜 Edit 👫 Copy 🥥 Delet	e 8/14/2019 10:18:56 AM	Daniel Oteng	Okyerekrom	4.5	\$632	6yrs	COCOA, PLANTAIN,	25749.015	
	🗌 🥜 Edit 引 Copy 🥥 Delet	e 5/29/2019 10:18:56 AM	Mame Grace	Meseum	6	\$700	8yrs	MAIZE, PLANTAIN, BANANA,	26877.25	
	🗌 🥜 Edit 👫 Copy 🥥 Delet	e 2/12/2019 3:39:30 PM	Yaw Benpong	Aprade	5	\$720	7yrs	COCOA, PLANTAIN, CITRUS,	26883.1125	
	🗌 🥜 Edit 👫 Copy 🥥 Delet	e 8/7/2019 10:18:56 AM	Kojo Kyere	Asokore Manpong	0.5	\$854	9yrs	COCOA,	3106.24	
	🗌 🥜 Edit 👫 Copy 🤤 Delet	e 04/09/2019 5:40:53 PM	KWASI	KOKOBRA	1	2	2	COCOA	6290	

Figure 3.2 MySQL COMPACAL-G database

4. CONCLUSIONS AND RECOMMENDATIONS

4.1 Compensable Agricultural Resources

Modern geo-spatial technologies like remote sensing and GIS as well as ICT tools like ODK care useful tools to derive improved spatial data of major agricultural produce in Ghana. These technologies improve the duration of data collection which has been a major cause of compensation delays, which affect vulnerable farmers as well as project delivery. Fourteen (14) major compensable cash and food crops were identified across the country as compensable agricultural products. The major agricultural resources identified included the following:

- (i) food crops (maize, cassava, yam, rice, plantain etc.);
- (ii) cash crops (cocoa, coffee, rubber, oil palm, cashew etc.); and
- (iii) citrus (orange, pineapple, mango, coconut etc.).

4.2 The COMPACAL-G Model

The model (Equations 1.2 and 1.3) provide a better avenue to adequately compensate farmers than the current practice by the Lands Commission, which does not adequately compensate for all the development cost, inconvenience and future income. It is fair and transparent. The model is statistically significant. COMPACAL-G will improve livelihoods for vulnerable groups, especially in rural communities who continue to lose their land to large mining companies, industrial establishments and government infrastructure projects.

4.3 MySQL COMPACAL-G Programme

The programme allows for easy, fast and efficient way of generating compensation. The system has a log-in administrator system to protect the integrity of the database. The system can easily retrieve, query, manage, analyse and store data.

References

- Adu-Gyamfi, A. (2012), "An overview of compulsory land Acquisition in Ghana: Examining its Applicability and Effects", *Environmental Management an Sustainable Development*, Vol.1, Issue 2, pp. 187-203.
- Akrofi, E. O. and Whittal, J. (2013), "Compulsory Acquisition and Urban Delivery in Customary Areas in Ghana", *South African Journal of Geomatics*, Vol. 2, No. 4, August, pp. 280-295.
- Amissah, S. (2018), "Financing, Commercialisation of Ghana's Agriculture: An analysis" <u>https://www.myjoyonline.com/opinion/2018/February-17th/agricultural-financing-and-commercialisation-of-ghanas-agriculture.php</u>. Accessed: May 23, 2018.
- Anim-Odame, W. K. (2011), "Compulsory Acquisition and Compensation in Ghana: Principles and Practice", American Real Estate Society Conference, Seattle, Washington, USA, April, wwwafrer.org. Accessed: Dec. 10, 2017.
- Aryeetey, E. and Kanbur, R. (2007), Economy of Ghana: Analytical Perspectives on Stability, Growth and Poverty, James Curry Oxford and Woeli Publishing Services, Accra, 433 pp.
- Chen, Y., Zhou, Y., Ge, Y., An, R., and Chen, Y. (2018), "Enhancing Land Cover Mapping through Integration of Pixel-based and Object-based Classifications from Remotely Sensed Imagery", Remote Sensing Vol.10, No. 77, pp.1-15.
- Clark, N. L. (1994), "Ghana: A Country Study" <u>Area Handbook Series</u>, Library of <u>Congress</u> Federal Research Division, Washington DC, pp. 158-162.
- FAO. (2008a), "Good governance and land tenure and administration", FAO Land tenure series no. 9, Land Tenure and Management Unit (NRLA), Rome, <u>www.fao/nr/lten/abst/lten_071101_e</u>. Accessed: Dec 10, 2017.
- FAO. (2008b), "Compulsory Acquisition of Land and Compensation", FAO Land Tenure Studies 10, Rome, Italy, <u>www.fao.org</u>. Accessed: Dec 14, 2017.
- Fritz, S., McCallum, I., Schill, C., Perger, C., Grillmayer, R., Archard, F., Kraxner, F. and Obersteinei, M. (2009), "The Use of Crowd Sourcing to improve global land cover", Remote Sensing, Vol.1, pp.345-354.
- Jaggerson, J. (2013), *Shorting Bonds & Profiting from Inflation, ed.1*, Confidence Interval, USA, 172 pp.
- King, R. and Sumbo, D. K. (2015), "Implications of Compulsory Land Acquisition and Compensation in Ghana: Case Study of Land Acquisition for the Suame-Buoho Road Reconstruction in Kumasi," *Journal of Science and Technology*, Vol. 35, No. 2, pp. 100-113.

A Model for Determining Compensation Package (COMPACAL-G) for Compulsorily Acquired Land in Ghana (10258) Daniel Asenso-Gyambibi, Bernard Kumi-Boateng and Daniel Mireku-Gyimah (Ghana)

- McKay, A. and Aryeetey, E. (2004), "Operationalizing Pro-Poor Growth: A Country Case Study on Ghana" *World Bank Report*, Vol. 1, 72 pp.
- Mireku-Gyimah, D. (1997), "Formulation of Compensation Policy for Farms Destroyable by Mining Activities in Ghana: A Case Study", *Ghana Mining Journal*, Vol. 3, Nos. 1 & 2, pp. 94-100.
- MOFA. (2016b), *Agriculture in Ghana: Facts and Figures*, 25th ed., Ministry of Food and Agriculture Statistics, Research and Information Directorate (SRID), 121 pp.
- Obeng-Odom, F. (2010), "An urban twist to politics in Ghana", *Habitat International*, pp. 392-399.
- UN (2010), Report on Ghana's Mining Sector for the 18TH Session of the United Nation's Commission on Sustainable Development, United Nations Commission on Sustainable Development, 33 pp.
- Wayo Seini, A. and Nyanteng, V. K. (2003), "Afrint Macro Study: Ghana Report" *Institute* of Statistical, Social and Economic Research, University of Ghana, Legon, Ghana, 63 pp.
- World Bank. (2015), "Country Data Report for Ghana, 1996-2013", <u>https://data.worldbank.org/country/Ghana</u>. Accessed: April 22, 2018

BIOGRAPHICAL NOTES

ASENSO-GYAMBIBI, Daniel is a Principal Research Scientist, Geo-Informatics and the Director of CSIR-Building and Road Research Institute in Ghana. He has been working in the area of research and consultancy in the built environment for 21 years. He has been involved in projects in land management and administration, LIS, GIS, mapping, engineering and hydrographic surveys, geo-spatial technologies for health, agriculture, transport and mining. He played key role in Ghana's Land Administration Project (Pilot, Phases I & II). He has published in various fields of interests. He is a member of the Ghana Institution of Surveyors, Ghana Institution of Engineering and the Research Staff Association of Ghana.

KUMI-BOATENG, Bernard is an Associate Professor in Geomatic Engineering at the University of Mines and Technology, Ghana. He is a member of the Ghana Institution of Surveyors, Ghana Institution of Engineering and the University Teachers Association of Ghana. He has over 15 years experience as a lecturer, examiner and consultant.

MIREKU-GYIMAH, Daniel is a distinguished Professor and Consultant in Mining Engineering with extensive experience. He was the first Vice Chancellor of the University Mines and Technology, Ghana. He has published extensively in his area of specialization and on the Board of many companies and institution. He continues to mentor lecturers and students at the post graduate level