Surveying of Oil Theft Activities in Wetlands Nigeria – A Case Study of Niger Delta Region.

Sylvester Efe OWHOJETA (Nigeria)

ABSTRACT

Key words: Surveying, Oil Theft, Wetlands, Niger Delta

Surveying, a means of finding the area of any part of the earth's surface, the lengths and directions of the boundary lines, and the shape of the surface and with accurately showing the results on paper, has been effective in the exploration of oil and gas reserves, development of oil fields, and laying of flow and pipelines in wetlands Nigeria; and also, in the discovery of oil theft activities in the region.

Commercial exploitation of Nigeria oil and gas reserves began in 1956, shortly after the discovery of oil at Oloibiri in Bayelsa State. The export of the crude oil accounts for 90% of the country's foreign exchange earnings and more than 70% of its total budget expenditure. Over the years, oil that is meant to be a blessing has constituted a nuisance, leading to environmental degradation, loss of farmlands, loss of fishing grounds, communal clashes, militancy, cultism, and the total breakdown of moral values in the region.

The total neglect of the region because of poor governance and corruption provided the platform for the twin problems of oil theft for export and illegal refining. It is estimated that Nigeria losses 470,000 bpd of crude oil amounting to \$700 million monthly due to oil theft, although others speculate much more than this figure. Artisanal refining has worsened the already degraded environment by oil spills and industrial discharges. The art of the oil theft is an organized crime with local and International Oil Company (IOC) staff, government officials, security personnel, local leaders, and sundry. This menace has led to environment degradation, huge economic losses, and social vices, and if not stopped now, the impact could be more devastating.

The oil theft popularly known as illegal oil bunkering has become a regular activity in the Niger Delta region of Nigeria. Despite the huge financial cost on the part of the government and the multinational oil companies, the perpetrators of this business continue to expand their operations in the creeks leading to environmental degradation of the region.

This paper presents a review of surveying involvement in oil theft activities in terms of providing geomatics information of the locations and pipelines right of ways in the region, and guide as a tool to exposing the illegal activities such that they can be curbed to stop the activities completely.

Surveying of Oil Theft Activities in Wetlands Nigeria – A Case Study of Niger Delta Region. (12640) Sylvester Efe Owhojeta (Nigeria)

FIG Working Week 2024 Your World, Our World: Resilient Environment and Sustainable Resource Management for all Accra, Ghana, 19 – 24 May 2024

INTRODUCTION

What is Oil Theft and Illegal Bunkering?

- Oil theft refers to the illegal taking away or stealing of crude oil or its refined products from pipelines, or storage facilities by whatever means and diverting it for personal gain, while illegal bunkering is the act of hacking into pipelines to steal crude oil which is later refined or sold abroad.
- In the context of Nigeria, oil theft is constituted as the illegal appropriation of refined oil or crude oil from the various multinational oil companies that are positioned in the country through the process of oil bunkering.

This illegal act leads to financial losses for companies, governments, and communities.

What is Oil Theft Point (OTP)?

• An illegal tapping point on the pipeline. It can also be referred to as bunkering point (BP) on the pipeline.

Surveyors in Oil Theft Point (OTP) Discovery.

- Provide geomatics information of the location and coordinates of tapped point on the pipelines.
- Conduct regular inspections, surveys, and audits of oil pipelines routes.
- Assess and monitor the infrastructure for any signs of tampering, leaks, or illegal connections, identify vulnerabilities and areas prone to theft.
- Employ technologies and techniques to maintain the integrity and security of oil related assets.

Surveying of Oil Theft Activities in Wetlands Nigeria – A Case Study of Niger Delta Region. (12640) Sylvester Efe Owhojeta (Nigeria)

FIG Working Week 2024 Your World, Our World: Resilient Environment and Sustainable Resource Management for all Accra, Ghana, 19 – 24 May 2024

Oil Theft in Nigeria.

- Is considered an illegal appropriation of crude or refined oil products from the pipelines of multinational oil companies.
- Is facilitated by co-operation between security forces, militia organizations, the local population, and oil company employees.
- Is primarily cellular rather than hierarchical.
- Requires frequent collaboration between variety of random players depending on the level of oil theft being committed.
- The key players use methods such as hot-tapping and cold-tapping to perform oil bunkering and steal thousands of barrels of oil per day from established oil pipelines.
- Can also occur during the transportation of the crude oil product to the oil shipping terminals for export.

The Niger Delta Region.

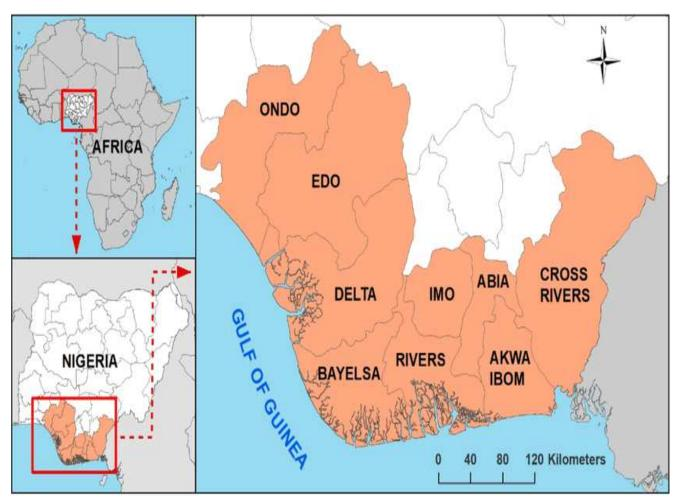
- Is a densely populated region in Nigeria, known for its vast network of wetlands comprising of rivers, creeks, and mangrove swamps.
- Is an important hub for oil production in Nigeria, making it one of the world largest oil producing regions.
- Is culturally diverse, home to numerous ethnic groups with unique traditions and languages.
- Is a densely vegetated wetland.

Unfortunately, the region has faced environmental degradation due to oil spills, illegal oil refining, and inadequate waste management practices, leading to ecological damage, health issues, and socio-economic challenges for the local communities, and militancy.

Surveying of Oil Theft Activities in Wetlands Nigeria – A Case Study of Niger Delta Region. (12640) Sylvester Efe Owhojeta (Nigeria)

FIG Working Week 2024 Your World, Our World: Resilient Environment and Sustainable Resource Management for all Accra, Ghana, 19 – 24 May 2024

LOCATION AND MAP OF THE CASE STUDY REGION



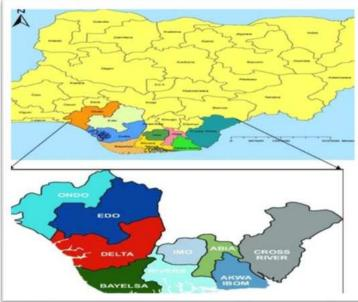
Map of Niger Delta Region in Southern Nigeria

Surveying of Oil Theft Activities in Wetlands Nigeria – A Case Study of Niger Delta Region. (12640) Sylvester Efe Owhojeta (Nigeria)

FIG Working Week 2024 Your World, Our World: Resilient Environment and Sustainable Resource Management for all Accra, Ghana, 19 – 24 May 2024

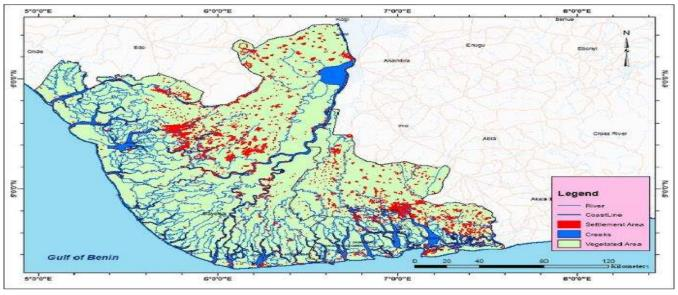
Surveying of Oil Theft Activities in Wetlands Nigeria – A Case Study of Niger Delta Region. (12640) Sylvester Efe Owhojeta (Nigeria)

LOCATION AND MAP OF THE CASE STUDY REGION contd...





Map of Nigeria Showing Exact Position of Niger Delta States.



Map of Niger Delta Region Showing Water Bodies and Settlements

Surveying of Oil Theft Activities in Wetlands Nigeria – A Case Study of Niger Delta Region. (12640) Sylvester Efe Owhojeta (Nigeria)

FIG Working Week 2024 Your World, Our World: Resilient Environment and Sustainable Resource Management for all Accra, Ghana, 19 – 24 May 2024

Surveying of Oil Theft Activities in Wetlands Nigeria – A Case Study of Niger Delta Region. (12640) Sylvester Efe Owhojeta (Nigeria)

OIL THEFT ACTIVITIES



Illegal Siphon Hoses Discovered During Pipelines ROW Surveillance



Discovered Siphon Hoses Destroyed During Pipelines ROW Surveillance

Surveying of Oil Theft Activities in Wetlands Nigeria – A Case Study of Niger Delta Region. (12640) Sylvester Efe Owhojeta (Nigeria)

FIG Working Week 2024 Your World, Our World: Resilient Environment and Sustainable Resource Management for all Accra, Ghana, 19 – 24 May 2024

Surveying of Oil Theft Activities in Wetlands Nigeria – A Case Study of Niger Delta Region. (12640) Sylvester Efe Owhojeta (Nigeria)

OIL THEFT ACTIVITIES contd...



Exposed OTP Cofferdam, Illegal Line and Mother Valve Along Pipeline ROW



Illegal Refinery Setup Within Pipelines ROW Locations

Surveying of Oil Theft Activities in Wetlands Nigeria – A Case Study of Niger Delta Region. (12640) Sylvester Efe Owhojeta (Nigeria)


FIG Working Week 2024 Your World, Our World: Resilient Environment and Sustainable Resource Management for all Accra, Ghana, 19 – 24 May 2024

Surveying of Oil Theft Activities in Wetlands Nigeria – A Case Study of Niger Delta Region. (12640) Sylvester Efe Owhojeta (Nigeria)

OIL THEFT ACTIVITIES contd...



Tapped Point and Illegal Line Connected to the Main Pipeline




Map Showing Suspected OTP Along Pipelines ROW

Surveying of Oil Theft Activities in Wetlands Nigeria – A Case Study of Niger Delta Region. (12640) Sylvester Efe Owhojeta (Nigeria)

FIG Working Week 2024 Your World, Our World: Resilient Environment and Sustainable Resource Management for all Accra, Ghana, 19 – 24 May 2024

Surveying of Oil Theft Activities in Wetlands Nigeria – A Case Study of Niger Delta Region. (12640) Sylvester Efe Owhojeta (Nigeria)

OIL SPILL IMPACT ALONG PIPELINE ROW DUE TO SUSPECTED OTP



Surveying of Oil Theft Activities in Wetlands Nigeria – A Case Study of Niger Delta Region. (12640) Sylvester Efe Owhojeta (Nigeria)

FIG Working Week 2024 Your World, Our World: Resilient Environment and Sustainable Resource Management for all Accra, Ghana, 19 – 24 May 2024

Surveying of Oil Theft Activities in Wetlands Nigeria – A Case Study of Niger Delta Region. (12640) Sylvester Efe Owhojeta (Nigeria)

SURVEYING OF OIL THEFT ACTIVITIES

It is important to clarify that the surveying profession itself is not inherently involved in or supportive of illegal activities, including oil theft. Surveyors are trained professionals who typically adhere to ethical standards and legal guidelines. Their work is primarily focused on tasks such as mapping, measuring, and assessing land for legitimate purposes. However, surveying techniques and technologies can be used by law enforcement or security agencies to monitor and combat illegal activities, including oil theft.

Some ways in which surveying can be applied to address oil theft are specified below:

Aerial Surveys:

Aerial surveys using drones or aircraft equipped with specialized sensors can be employed to monitor large areas, including oil facilities and pipeline routes. This helps in identifying any unusual activities, unauthorized connections, or signs of tampering.

GIS and Spatial Analysis:

Geographic Information Systems (GIS) can be used to analyze spatial data related to oil infrastructure. This includes creating maps that highlight vulnerable areas, assessing the terrain for potential illegal routes, and identifying areas prone to theft.

Remote Sensing:

Satellite imagery and other remote sensing technologies can be utilized to monitor changes in the landscape, identify oil spills, and detect any suspicious activities around oil facilities.

Monitoring Pipeline Integrity:

Surveying methods, such as ground-based measurements and inspections, are used to monitor the integrity of pipelines. This helps in identifying potential leaks or points of weakness that could be exploited for theft.

Utilization of Geospatial Technologies:

➤ A sure means of checking oil theft and destruction of oil facilities. Surveying and geoinformatics deal with activities on the earth surface, positioning, and movement of objects.

Surveying of Oil Theft Activities in Wetlands Nigeria – A Case Study of Niger Delta Region. (12640) Sylvester Efe Owhojeta (Nigeria)

FIG Working Week 2024 Your World, Our World: Resilient Environment and Sustainable Resource Management for all Accra, Ghana, 19 – 24 May 2024

THE ROLE OF SURVEYING IN OIL THEFT ACTIVITIES

Surveying, as a legitimate and ethical profession, plays a crucial role in various industries, including the oil and gas sector. In the context of oil theft, Surveyors are responsible for tasks such as:

Mapping and Reconnaissance:

✓ create detailed maps and surveys of oil facilities, pipelines, and other infrastructure.

Identifying Vulnerabilities:

 ✓ identifying vulnerabilities in the oil infrastructure, such as weak points in pipelines or areas where security is lacking.

Mapping Illegal Pipelines or Routes:

 \checkmark map and identify unauthorized pipelines or routes used by criminals for oil theft.

Identifying Weaknesses in Security Measures:

✓ assessing and identifying weaknesses in the security measures of oil facilities, pipelines, or storage areas, contributing to illegal activities.

Mapping and Surveying for Illegal Routes:

✓ identify potential illegal routes for the transportation of stolen oil. This could involve creating detailed maps that highlight vulnerable or less-patrolled areas.

• GIS for Planning Illegal Activities:

✓ Geographic Information Systems (GIS) can be used to analyze spatial data and plan activities. GIS could be misused to plan routes for theft, identify weak points in security, or analyze data to avoid detection.

Surveying of Oil Theft Activities in Wetlands Nigeria – A Case Study of Niger Delta Region. (12640) Sylvester Efe Owhojeta (Nigeria)

FIG Working Week 2024 Your World, Our World: Resilient Environment and Sustainable Resource Management for all Accra, Ghana, 19 – 24 May 2024

CONCLUSION

This paper presentation has revealed.

- It is crucial to differentiate between the legitimate use of surveying for monitoring and preventing illegal activities and any misuse of surveying skills for criminal purposes.
- It is important to note that any involvement of surveying practice in illegal activities is unethical and illegal.
- It is also important to reiterate that any involvement of surveyors in illegal oil theft activities is contrary to professional ethics and legal standards.

Legitimate surveying work is meant to contribute to legal and responsible spatial data management, urban planning, environmental monitoring, and various other applications. The legitimate surveying professionals are to contribute to responsible infrastructure development and environmental monitoring processes, and they are not or should not be involved in supporting illegal activities, such as oil theft.

If there are suspicions or concerns about the misuse of surveying information in illegal activities or you suspect oil theft activities along pipeline right of ways and any oil field facilities, it is important to report such activities to the appropriate/relevant authorities and law enforcement agencies.

Surveying of Oil Theft Activities in Wetlands Nigeria – A Case Study of Niger Delta Region. (12640) Sylvester Efe Owhojeta (Nigeria)

FIG Working Week 2024 Your World, Our World: Resilient Environment and Sustainable Resource Management for all Accra, Ghana, 19 – 24 May 2024

Surveying of Oil Theft Activities in Wetlands Nigeria – A Case Study of Niger Delta Region. (12640) Sylvester Efe Owhojeta (Nigeria)

REFERENCES

The Political Ecology of Oil and Gas Activities in Nigerian Aquatic Ecosystem, January 2018

European Scientific Journal, October 2020

Density Modelling from Well Analysis of Fields [Sand API< 75 and Shale API> 75], Niger Delta Basin May 2020, <u>https://www.researchgate.net</u>

Map of the Niger Delta Region in Southern Nigeria, https://www.researchgate.net

Wikipedia The Free Encyclopedia, January 2021

This Day Newsletter, Surveyor General Advises Operators to Deploy Geospatial Tech, <u>https://www.thisdaylive.com/index.php/2022/07/12/surveyor-general-advises-operators-to-deploy-geospatial-tech-to-curb-oil-theft</u>

The Upsurge of Oil Theft and Illegal Bunkering in the Niger Delta Region of Nigeria, May 2015, Mediterranean Journal of Social Sciences, <u>https://www.researchgate.net</u>

Surveying of Oil Theft Activities in Wetlands Nigeria – A Case Study of Niger Delta Region. (12640) Sylvester Efe Owhojeta (Nigeria)

FIG Working Week 2024 Your World, Our World: Resilient Environment and Sustainable Resource Management for all Accra, Ghana, 19 – 24 May 2024

Surveying of Oil Theft Activities in Wetlands Nigeria – A Case Study of Niger Delta Region. (12640) Sylvester Efe Owhojeta (Nigeria)

BIOGRAPHICAL NOTES

OWHOJETA Sylvester Efe, is a Registered Surveyor with the Surveyors Council of Nigeria (SURCON), a Member of the Nigerian Institution of Surveyors (NIS) and Fellow of the Institute of Management Consultants (IMC). An author of the book Early Production System (EPS) Barge Movement – Installation at Olero Creek Production Platform, Benin River Area (by Lambert Academic Publishing). Graduated with a B.Sc. (Hons) degree in Surveying, Geodesy and Photogrammetry from the University of Nigeria, Nsukka, Nigeria and obtained a Masters degree in Petroleum Economics from Ambrose Alli University, Ekpoma, Nigeria. He has been on contract engagement with the oil and gas sector since July 2005, working extensively in the Niger Delta region of Nigeria. He has presented different technical papers at the FIG Working Weeks 2008, 2009, 2011, and 2017 in Stockholm-Sweden, Eilat-Israel, Marrakech-Morocco, and Helsinki-Finland respectively.

CONTACT:

Owhojeta, Sylvester Efe Survey Coordinator Mobile: +234-805-275-6804, +234-803-721-0631 Email: slyefejeta@gmail.com

Surveying of Oil Theft Activities in Wetlands Nigeria – A Case Study of Niger Delta Region. (12640) Sylvester Efe Owhojeta (Nigeria)

FIG Working Week 2024 Your World, Our World: Resilient Environment and Sustainable Resource Management for all Accra, Ghana, 19 – 24 May 2024

Surveying of Oil Theft Activities in Wetlands Nigeria – A Case Study of Niger Delta Region. (12640) Sylvester Efe Owhojeta (Nigeria)