FIG Norking Week 2024 19-24 May Accra, Ghana Your World, Our World: Resilient Environment Accra, Ghana

TS07F: Accelerating Land Administration Success: Powered by GNSS CORS Networks

TS07F: Special Panel Discussion

Tuesday 21 May 2024 14:30-16:00

Kundum Room, La Palm

Commission 5 Positioning and Measurement Commission 7 Land Administration









FIG Norking Week 2024 19-24 May Vour World, Our World: Resilient Environment Accra, Ghana

Session Overview

Introduction

Some changes to the Agenda

Keynote Presentations from Panellists

Panel Discussion

Attendees

Open Questions





FIG Norking Week 2024 19-24 May Accra, Ghana Your World, Our World: Resilient Environment Accra, Ghana

Setting the Scene – Administration of Land Parcels & Titles

Land Administration is a mega-complex process with myriad steps, connected to

Legal frameworks

Institutional frameworks

Spatial frameworks

Requiring consistent coordinate reference systems (CRS)

Challenges exist in all frameworks – especially Cultural!!

There is no 'One Solution fits all'

Best practices can help to overcome challenges and minimise inefficiencies





FIG FIG Working Week 2024 19-24 May Accra, Ghana Your World, Our World: Resilient Environment Accra, Ghana

Setting the Scene – Spatial Framework Tools

GNSS CORS (and Networks) are a tool ideally suited for land surveying and mapping CORS = Continuously Operating Reference Stations, 24/7/365

Providing consistent and reliable georeferencing over a given area

Multiple purpose and applications (surveying, agriculture, engineering, transportation, geodesy, science, timing et al)

Without a georeferencing datum, land titles could be ambiguous, untraceable and unFAIR



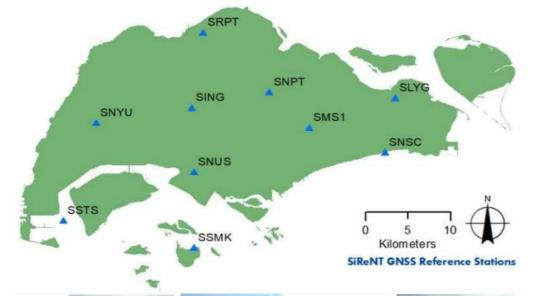


FIG Working Week 2024 Resilient Environment and Sustainable 19-24 May Accra, Ghana Resou

Your World, Our World: and Sustainable **Resource Management**

Singapore's Precise GNSS Infrastructure

Credit: Dr. Victor Khoo. SLA, SG



Singapore Satellite Positioning Reference Network (SiReNT)



- National Reference System for Surveying Mapping and GIS
- Adopt Global Navigation Satellite Systems (GNSS) technology
- Support up to cm level real-time positioning and navigation









Precise GNSS **supports** Cadastral Mapping < > Cadastral Mapping **benefits from** Precise GNSS







Utilization of CORS Network to establish Integrated Survey Network directly used for Cadastral Survey

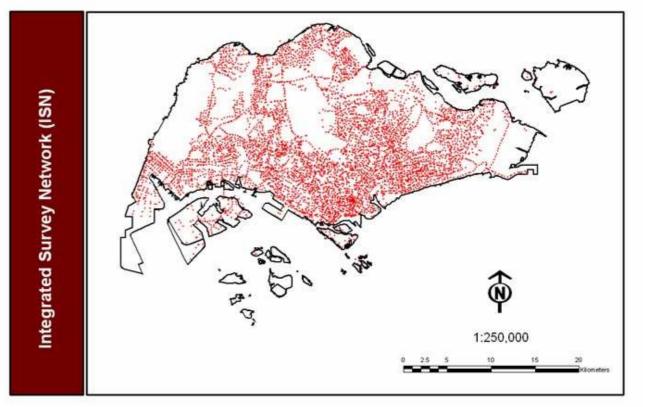






FIG Working Week 2024 Resilient Environment and Sustainable IG 19-24 May Accra, Ghana for All

Your World, Our World: and Sustainable **Resource Management**



Precise GNSS Supports National Mapping







Aerial Photogrammetry and Airborne Laser Scanning



Mobile Laser Scanning on the **Public Roads**



Rapid Ground Penetration Radar for Underground Utility Mapping









Real-Time Kinematic (RTK) for Land Surveying and GIS Data Capture













Engaging with the Global GNSS Community

Markus Bradke¹, Ryan Ruddick², Allison B. Craddock³, Dr. <u>Ryan Keenan⁴</u>

- ¹ Helmholtz Centre Potsdam GFZ German Research Centre for Geosciences, Potsdam, Germany
- ² Geoscience Australia, Canberra, Australia
- ³ NASA Jet Propulsion Laboratory, California Institute of Technology, Pasadena, California, USA
- ⁴ Positioning Insights, Melbourne, Australia







IGS INTERNATIONAL G N S S SERVICE

IGS Mission

The International GNSS Service (IGS) provides, on an openly available basis, the **highest-quality Global Navigation Satellite System (GNSS)** data, products, services in support of:

- the Terrestrial Reference Frame
- Earth observation and research
- Positioning, Navigation and Timing (PNT)
- other applications benefitting science and society



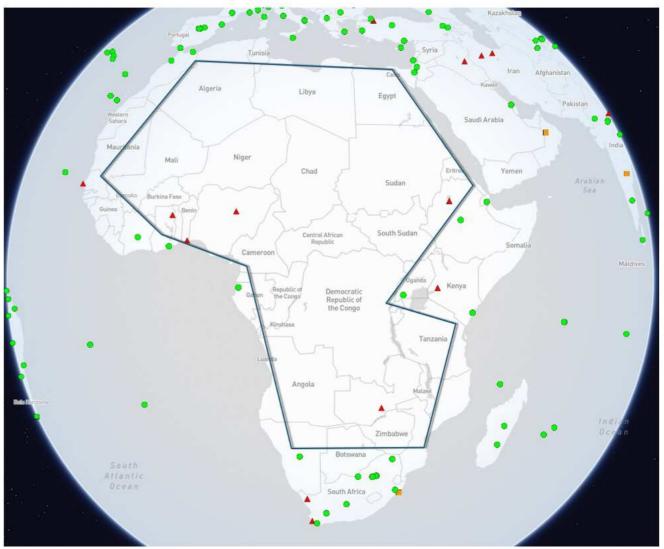
IGS Network . . 515 304 stations in 0° 116 countries/regions -180° -150° 120° 150° 180° -120 -90 -60 -30 30° 60° 900 To explore all stations, visit <u>https://network.igs.org</u>.

9



IGS CORS Contributions from Africa

Currently, there are 20* African countries contributing CORS to the IGS Network, 34 countries don't have single CORS within their national territory. Most of the stations are maintained by foreign partners. There is a significant gap in central Africa, where contributions are notably lacking.



.

Table of Contents

References	4
1 Introduction	8
1.1 Procedure for Becoming an IGS Station	8
1.2 Waivers for non-compliant Stations	9
2 Summary of IGS CORS Guidelines	10
3 IGS CORS Establishment and Operation	16
3.1 Signal Quality	16
3.1.1 Sky Visibility	16
3.1.2 Multipath	17
3.1.3 Radio Interference Sources	17
3.2 Site Stability	18
3.2.1 Monument Foundation	18
3.2.2 Antenna Monuments	18
3.2.3 Antenna Mounts	19
3.3 Power and Communications	20
3.3.1 Power Supply	20
3.3.2 Communications	20
4 GNSS Equipment	22
4.1 GNSS Receiver	22
4.2 GNSS Antenna	23
4.3 Antenna Cable	25
4.4 Meteorological Sensors	27
5 Data and Metadata	28
5.1 Signal Tracking and Data Recording	28
5.1.1 High-Rate Data	29
5.1.2 Real-Time Data	29
5.1.3 Meteorological Data	30
5.2 File Naming Conventions	30
5.2.1 RINEX v.4/v.3	30
5.2.2 RINEX v.2	30
5.3 Data Quality	33
5.4 Metadata	34
5.4.1 IGS Site Log/GeodesyML	34
5.4.2 RINEX Headers	35
5.4.3 Digital Photographs	36
5.4.4 Individual Antenna Calibrations	37
5.4.5 Data Protection Compliance	37
5.5 Announcements	38



CORS Guidelines

The "<u>Guidelines for Continuously Operating</u> <u>Reference Stations in the IGS</u>" is now available to assist station owners and operators in planning and maintaining CORS. Translations to other languages than English would be welcome.





Conclusion

- The IGS plays a crucial role in advancing our understanding of Earth and supporting a wide range of applications benefiting science and society
- Through its global network of reference stations and collaborative efforts, the IGS provides highquality GNSS data, products, and services essential for precise positioning and Earth observation
- A notable gap remains in central Africa that needs to be addressed through increased outreach and collaboration to ensure broader participation and representation from all regions
- We will continue advocating for the expansion of the IGS network, particularly in underrepresented areas

FIG Working Week 2024 Resilient Environment and Sustainable 19-24 May Accra, Ghana Resou

Your World, Our World: and Sustainable **Resource Management**

FIG Publications







https://fig.net/resources/publications/figpub/index.asp





FIG FIG Working Week 2024 19-24 May Accra, Ghana Your World, Our World: Resilient Environment Accra, Ghana

Panellists

- Ms. Izuegbu Ogochukwu Uju (Nigeria)
 - GIS Analyst, Office of the Surveyor-General of the Federation of Nigeria
- Ms. Rachael Umazi Gedion (Kenya)

Principal Surveyor, Regional Centre for Mapping of Resources for Development (RCMRD)

Mr. Nicholas Brown (Germany)

Head of Office, United Nations Global Geodetic Center of Excellence (UN-GGCE)

Mr. Aslam Parker (South Africa)

Chief Director: National Geospatial Information at Department of Agriculture, Land Reform and Rural Development





FIG Norking Week 2024 19-24 May Vour World, Our World: Resilient Environment Accra, Ghana

Panel Discussion

Panel Discussion

Attendees

Open Questions







How can land administration activities benefit from a GNSS CORS infrastructure?

Could they be an obstacle?







Which comes first – a land administration policy or GNSS CORS stations?







How can we access funding for GNSS CORS for land administration purposes?







Based on your experience, if you had 1 wish for GNSS CORS to boost the 'spatial framework' of land administration, what would it be?







How can my organisation learn more about GNSS CORS for land administration purposes?





FIG FIG World, Our World: 19-24 May Nour World, Our World: Accra, Ghana Nour World: Accra, Ghana Nour World: Accra, Ghana Nour World: Resilient Environment Accra, Ghana Nour World: Resilient Environment for All

Closing Summary

Effective Land Administration relies upon accurate and consistent spatial frameworks, which can be provided efficiently by GNSS CORS networks

Effective GNSS CORS networks can:

Support **precise and consistent** mapping with scalability to nations and regions Support multiple industry sectors and demonstrate strong ROIs over their lifetime TS08F GNSS CORS Reference Stations and Networks – Session 2 for Technical Experts..... This room, at 16:30-18:00

Future Joint C5/7 Sessions at WW25 in Brisbane, and Congress 2026 in Cape Town



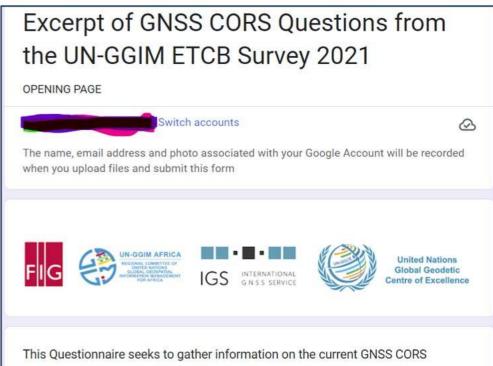




GNSS CORS Infrastructure Survey – Africa

- Com5 supporting partners UN-GGIM: Africa, IGS and UN-GGCE on this Infrastructure Survey
- Next Steps....
 - Increasing Responses
 - Portal creation
 - Initial layouts
 - Display at WW24 GNSS CORS sessions in support of Land Administration





This Questionnaire seeks to gather information on the current GNSS CORS Infrastructure and Capabilities within Africa. This information will help considerably to building a sustainable geodetic reference frame for Africa.

Ce questionnaire vise à recueillir des informations sur l'infrastructure et les capacités actuelles du GNSS CORS en Afrique. Ces informations contribueront considérablement à la construction d'un cadre de référence géodésique durable pour l'Afrique. Email Contact : -nicholas.brown@un.org; -fbale@bnetd.ci.

FIG Working Week 2024 Resilient Environment and Sustainable Accra, Ghana Resou 19-24 May

Your World, Our World: and Sustainable **Resource Management**

Information – Commission Pages on LinkedIn





FIG Commission 5 - Positioning and Measurement

Tools, techniques and procedures to educate and train surveying professionals in data collection and processing Surveying and Mapping Services - 228 followers Robert & 107 other connections follow this page



About Posts

Overview

FIG Commission 5 focuses on meeting the highest level of accuracy for Positioning and Measurement. It. provides the tools, techniques and procedures to educate and train surveying professionals everywhere. Appropriate methodology for data collection and processing are required to be successful in an era of global, integrated geospatial data.

Website

https://fig.net/organisation/comm/5/index.asp

Industry

Surveying and Mapping Services

Company size 10,001+ employees











Closing Thanks

To all

Panellists for their Presentations and Insights Attendees for their Participation and Questions

THANK YOU !!





FIG Working Week 2024 Resilient Environment and Sustainable 19-24 May Accra, Ghana Resou

Your World, Our World: Resource Management

SUSTAINABLE G ALS International Federation of Surveyors supports the Sustainable Development Goals

Commission 5

Positioning and Measurement

Serving Society for the Benefit of People and Planet









