Your World, Our World: **Resilient Environment** and Sustainable Resource Management for All

Documentation of Property Boundaries in Norway – the Røst Case

Leiv Bjarte Mjøs and Arve Leiknes

Western Norway University of Applied Sciences

















19-24 May

FIG Working Week 2024 Resilient Environment and Sustainable

Your World, Our World: and Sustainable Resource Management

Background

Since 2010 a nationwide and seemless digital cadastral map is in place in Norway Based on different sources

Quality can be poor, especially in rural and remote areas

Detailed and cumbersome rules for correcting the map

Since 2020 research and field courses at Røst

Goal: to test out simplified methods for correcting the map, and improve map quality







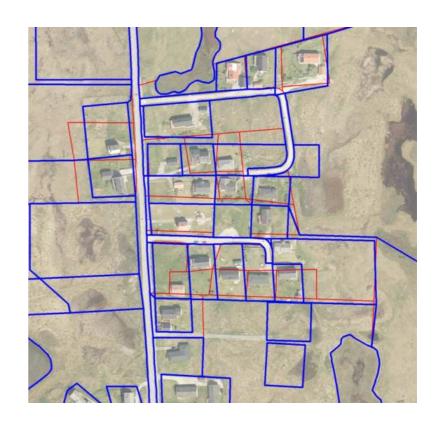


Accra, Ghana for All

Your World, Our World: and Sustainable Resource Management

Cadastral basics - rural areas

- Economic mapping from 1960
- Prior to 1980, no cadastral surveying in rural areas
- Cadastral surveying reform in 1980: Nationwide cadastral surveying, to be the responsibility of the municipalities
- Freedom of contract applies for property boundaries, the cadastral map has no legal force
- Boundary disputes to be settled in court
- Boundary marking in field will in general have evidantiary force

















Accra, Ghana for All

Your World, Our World: Resource Management

Sources of boundary information – land consolidation maps









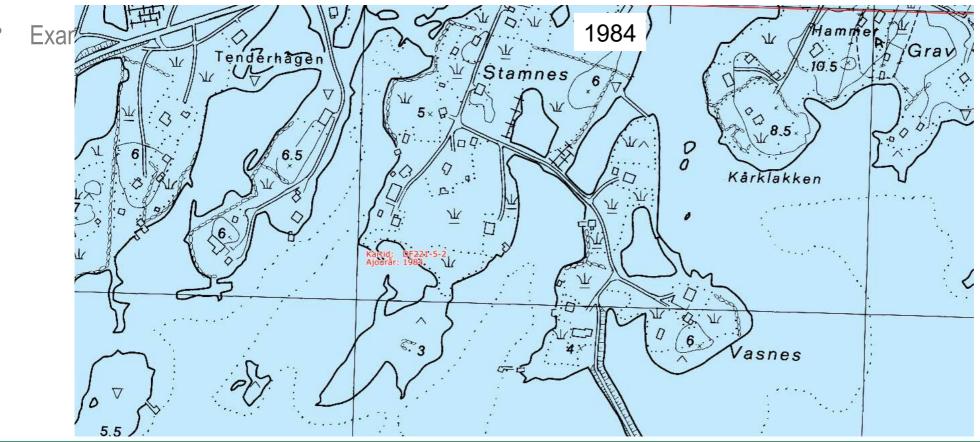




Accra, Ghana for All

Your World, Our World: Resource Management

Sources of boundary information – economic maps


















Accra, Ghana for All

Your World, Our World: and Sustainable Resource Management


Sources of boundary information – written boundary descriptions, survey certificates

Johan Nihen



Dile Bilsen og sydøstre del tilfeller Forelf Bilsen. Veirett over parreellen til felles utmark er vedtatt av kjøperen. Bile Bilsen får 1 kubeits. I Storfjellet beiter Skylddelingsforretning Undertegneds selger erkjenner feranstående sen riktig Rostlandet, du 22 april 124 mette's Samtlige i forretningen intresperte parter. Baboer var ikke varalet da det fantes ungavendig,da grene kores i berg i mordestlig rettning gjennom kores i berg til













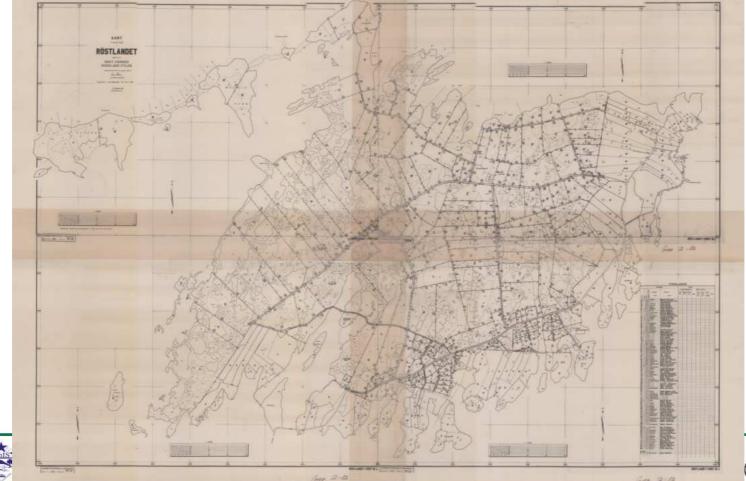




Accra, Ghana for All

Your World, Our World: Resource Management

The basis for the cadastral map at Røst is 4 land consolidation maps (1959)




















Accra, Ghana Resour

Your World, Our World: Resource Management

















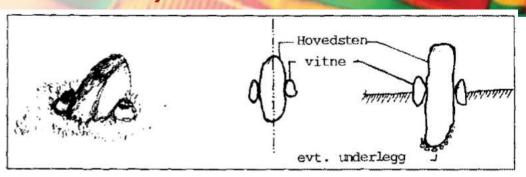


Accra, Ghana Resou for All

Your World, Our World: and Sustainable Resource Management

Boundary demarcation

- The earliest laws in Norway had provisions on how boundaries should be marked
- The Norwegian Code of the Realm of 1274 has these provisions: Boundary stones must be set down and buried where agreed on and attached 3 stones and they are called "lyrites".
- Boundary stone and chiseled cross in rock are dominant mad-made boundary marks until 1980
- In 1980 a standardized boundary mark was introduced



Boundary stone with two lyrites, scetch from Moen, S. (1983) Grensemerker



Standardized boundary mark instroduced in 1980














Accra, Ghana for All

Your World, Our World: Resource Management

Boundary marks - examples

















Accra, Ghana for All

Your World, Our World: Resource Management

Boundary marks - examples



















FIG Working Week 2024

Your World, Our Worlds

Resilient Environment
and Sustainable
Resource Management
for All

Your World, Our World: Resource Management



Accra, Ghana for All

Your World, Our World: Resource Management

Final comments

- During our field courses at Røst starting in 2020, students and teachers have updated and corrected approx. 15 – 20 % of the cadastral map in Røst mainland, by using different methods see: presentation Orlando 2023
- Field surveys and research in april 2024: measure the time spent, for calculating the costs for correcting a defined area in the cadastral map
- Knowledge about the cadastral map, sources of information and boundary marks are essential in this work

















FIG Working Week 2024 Your World, Our World, Resilient Environment and Sustainable Resource Management for All Your World, Our World, Resilient Environment and Sustainable Resource Management for All

Your World, Our World: Resource Management

Results















Accra, Ghana for All

Your World, Our World: and Sustainable Resource Management

More to read

Paasch, J. M., Paulsson, J., Skovsgaard, T., Mjøs, L. B., Halme, P., & Dyrkolbotn, S. (2023). Location and marking of cadastral boundaries in Nordic countries. Nordic Journal of Surveying and Real Estate Research, 7. https://doi.org/10.30672/njsr.115338












FIG Working Week 2027

Stavanger Norway 23-27 May

The Power of Where for the new Generations



Accra, Ghana for All

Your World, Our World: Resource Management



Commission 7

Cadastre and Land Management

Serving Society for the Benefit of People and Planet













































